S.K./G.W.

D.NELSON

SCALE

1''=150'

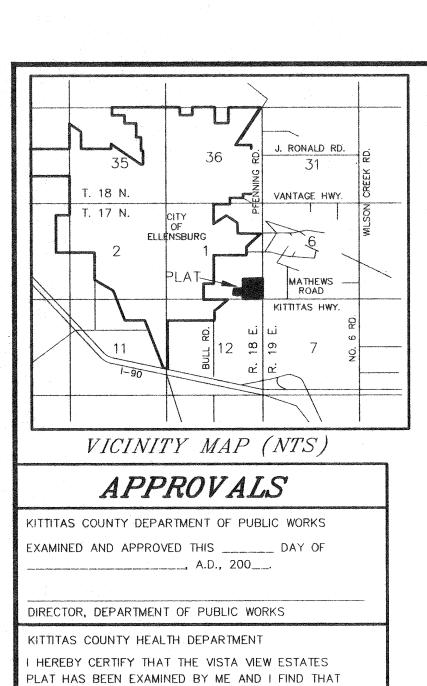
CHKD BY

Certificate No. 18092

04663

OF 3

SHEET



THE SEWAGE AND WATER SYSTEM HEREIN SHOWN DOES MEET AND COMPLY WITH ALL REQUIREMENTS

DATED THIS \_\_\_\_ DAY OF \_\_\_\_\_ A.D., 200\_\_\_.

OF THE COUNTY HEALTH DEPARTMENT.

KITTITAS COUNTY HEALTH OFFICER

CERTIFICATE OF COUNTY PLANNING DIRECTOR

KITTITAS COUNTY PLANNING COMMISSION.

KITTITAS COUNTY PLANNING DIRECTOR

KITTITAS COUNTY TREASURER

KITTITAS COUNTY ASSESSOR

PLATTING.

CHAIRMAN

ATTEST:

CERTIFICATE OF KITTITAS COUNTY TREASURER

YEAR IN WHICH THE PLAT IS NOW TO BE FILED.

CERTIFICATE OF KITTITAS COUNTY ASSESSOR

KITTITAS COUNTY BOARD OF COMMISSIONERS

, A.D., 200\_\_.

BOARD OF COUNTY COMMISSIONERS KITTITAS COUNTY, WASHINGTON

EXAMINED AND APPROVED THIS \_\_\_\_\_ DAY OF

NOTICE: THE APPROVAL OF THIS PLAT IS NOT A

GUARANTEE THAT FUTURE PERMITS WILL BE GRANTED.

I HEREBY CERTIFY THAT THE VISTA VIEW ESTATES

PLAT HAS BEEN EXAMINED BY ME AND I FIND THE PROPERTY TO BE IN AN ACCEPTABLE CONDITION FOR

PARCEL NO. 17-18-01086-0001, 0002 & 0003 AND

PARCEL NO. 17-18-01087-0001, 0002, 0003 & 0004

DATED THIS \_\_\_\_ DAY OF \_\_\_\_\_ A.D., 200\_\_

\_CLERK OF THE BOARD

EXPIRES: 7/20/06

County Auditor

Deputy County Auditor

I HEREBY CERTIFY THAT THE VISTA VIEW ESTATES PLAT HAS BEEN EXAMINED BY ME AND FIND THAT IT CONFORMS TO THE COMPREHENSIVE PLAN OF THE

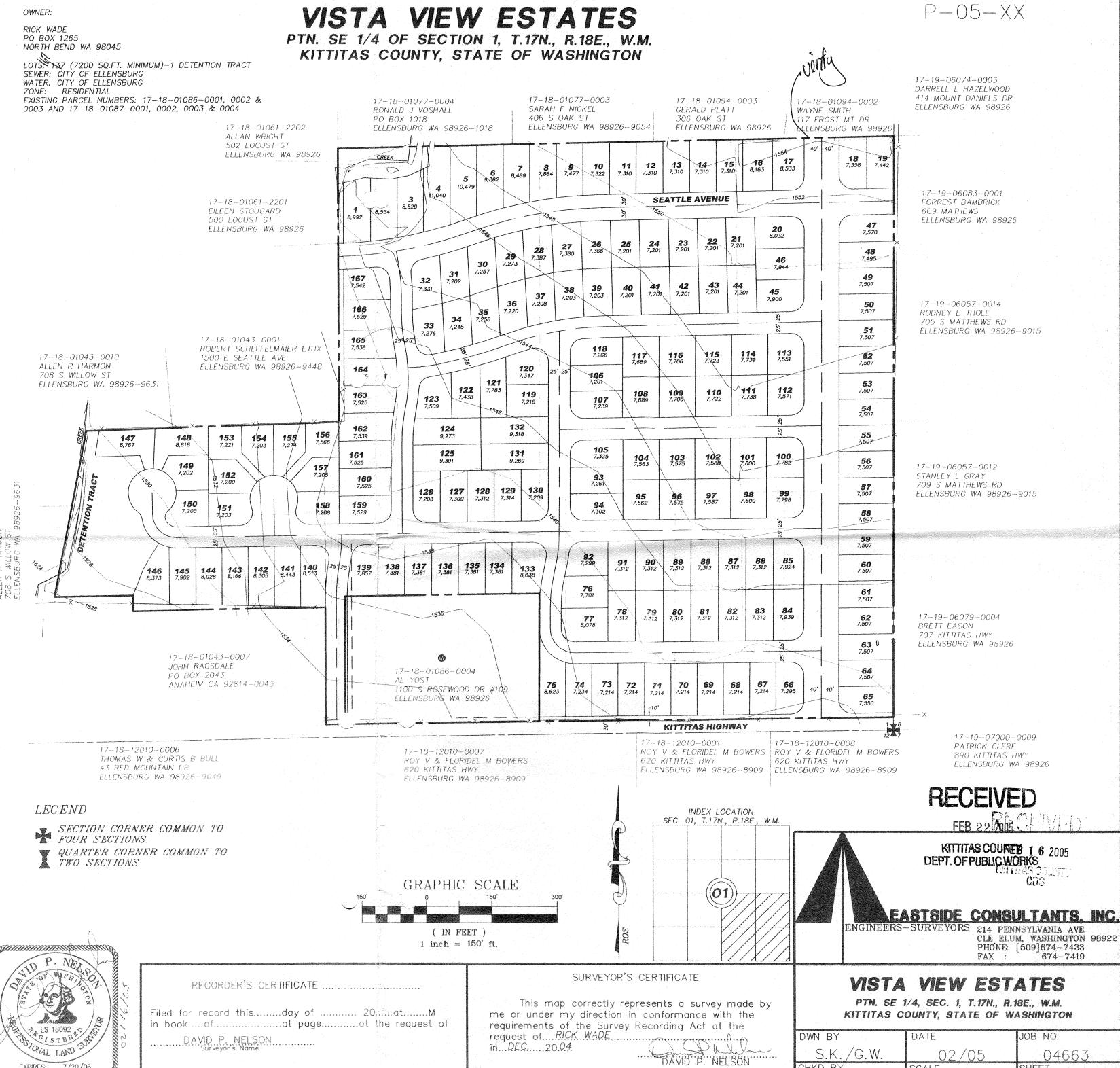
DATED THIS \_\_\_\_ DAY OF \_\_\_\_\_ A.D., 200\_\_.

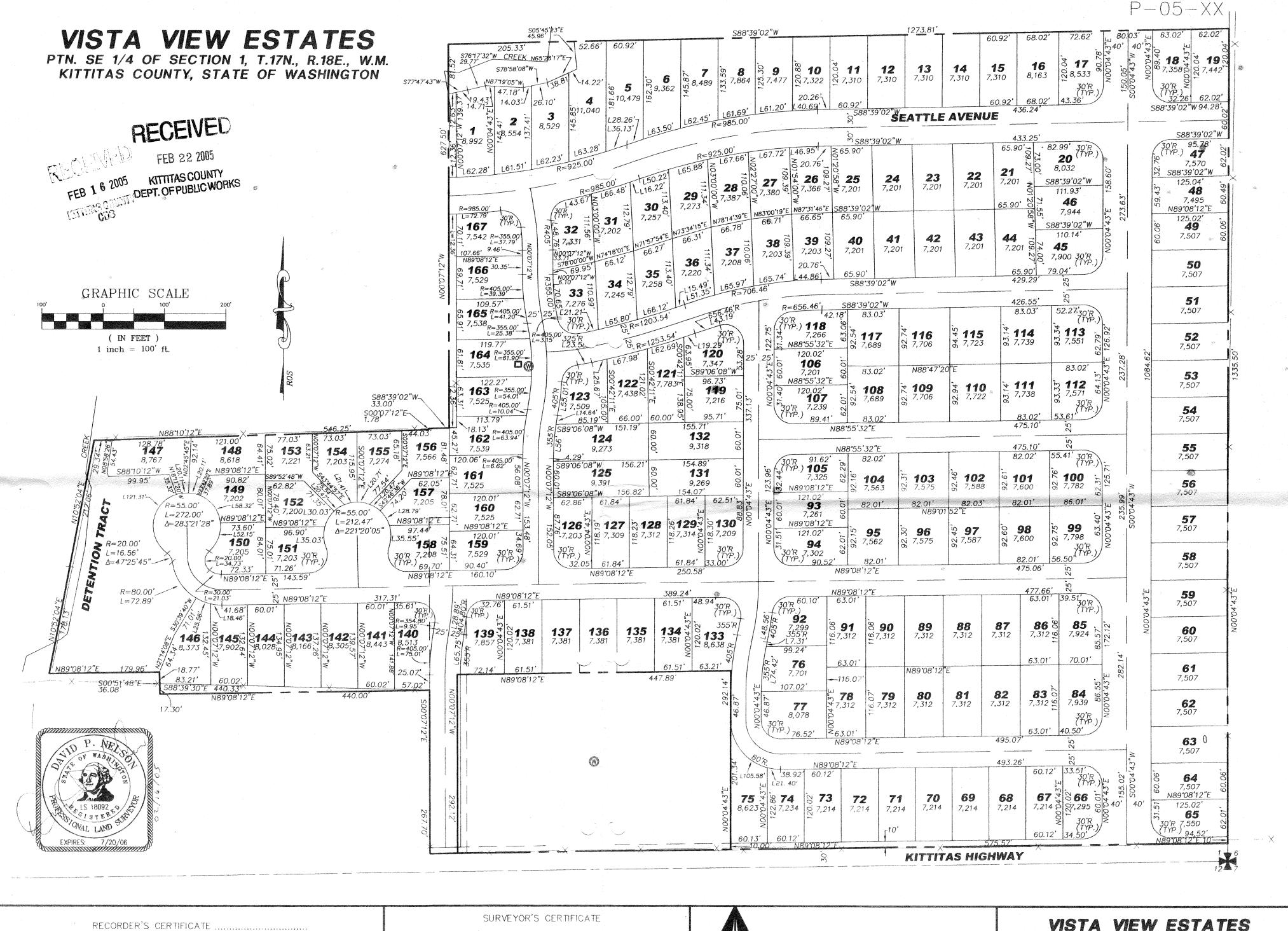
I HEREBY CERTIFY THAT THE TAXES AND ASSESSMENTS

ARE PAID FOR THE PRECEDING YEARS AND FOR THIS

PARCEL NO. 17-18-01086-0001, 0002 & 0003 AND

PARCEL NO. 17-18-01087-0001, 0002, 0003 & 0004 DATED THIS \_\_\_\_ DAY OF \_\_\_\_\_ A.D., 200\_\_





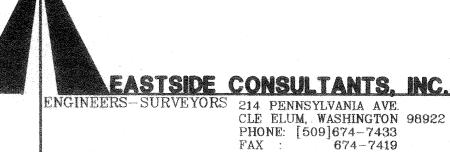
in book....of..........at page......at the request of DAVID P. NELSON Surveyor's Name

Deputy County Auditor

County Auditor

This map correctly represents a survey made by me or under my direction in conformance with the requirements of the Survey Recording Act at the request of ... RICK WADE ... in... DEC.... 20.04.

DAVID P. NELSON Certificate No...18092



### VISTA VIEW ESTATES

PTN. SE 1/4, SEC. 1, T.17N., R.18E., W.M. KITTITAS COUNTY, STATE OF WASHINGTON

- Anna	DWN BY	DATE	JOB NO.
	DWIN. DT	DAIL	00B NO.
a.	S.K./G.W.	02/05	04663
-	CHKD BY	SCALE	SHEET
-	D.NELSON	1"=100'	2 OF 3

### DEDICATION

reasonable grading of the roads and ways shown hereon

KNOW ALL MEN BY THESE PRESENTS that WE THE UNDERSIGNED OWNERS IN FEE SIMPLE, OF THE LAND TO BE SUBDIVIDED do hereby declare this plat and dedicate to the public forever all roads and ways shown hereon with the right to make all necessary slopes for cuts and fills, and the right to continue to drain said roads and ways over and across any lot or lots, where water might take a natural course, in the original

Following original reasonable grading of roads and ways hereon no drainage water on any lot or lots shall be diverted or blocked from their natural course so as to discharge upon any public road rights—of—way, or to hamper proper road drainage. Any enclosing of drainage waters in culverts or drains or rerouting thereof across any lot as may be undertaken by or for

the owner of any lot, shall be done by and at the expense of such owner.

IN WITNESS WHEREOF, We have hereunto set our hands and seal thisday of, A.D., 20

#### ACKNOWLEDGEMENT

### **ACKNOWLEDGEMENT**

STATE OF WASHINGTON )  onumber () s.s.			
) s.s.			
COUNTY OF			
On thisda	y of	and the second section operate distributions are second or the second section of the second section of the second second second second section second	20, befo
me, the undersigned, a Notary Public commissioned and sworn, personally a	in and for the State o	of Washington, duly	/
to me known to be the			President an
		Secretary, respe	ectively, of
State of the state		the corporation the	at executed the
foregoing instrument, and acknowledge voluntary act and deed of said corpor mentioned, and on oath stated that _said instrument and that the seal affi said corporation.	ation, for the uses an	d purposes therein authorized to e	
Witness my hand and official sec above written.	al hereto affixed the d	ay and year first	
	отвенен коммон темпера менения менения операти мерения дерима девигаю параметі фицеро повения чарацью, обливаю	minus unter amena punta munta manta habita parti anterinazione indica singata unter singata sinda singata sinda	nde enternes volkelvin enternes, meljanos operande mangens andeljan gamas p. (s) andre veneza.
	Notary Public in and		
	Washington, residing		
	My appointment expi	res	as the control out of the control out of the control of the contro

### ACKNOWLEDGEMENT

STATE OF WASHINGTON )
COUNTY OF
On this day personally appeared before me
to me known to be the individuals described in and who executed the within and foregoing instrument, and acknowledged that signed the same as free and voluntary act and deed, for the uses and purposes therein mentioned.
GIVEN under my hand and official seal this day of, 20

Notary Public in and for the State of

My appointment expires

Washington, residing at \_\_\_

### VISTA VIEW ESTATES

PTN. SE 1/4 OF SECTION 1, T.17N., R.18E., W.M. KITTITAS COUNTY, STATE OF WASHINGTON

EXISTING LEGAL DESCRIPTION:

LOTS 1, 2 AND 3 OF THE WADE SHORT PLAT NO. 1 (SP-94-35) AS PER SHORT PLAT RECORDED IN BOOK D OF SHORT PLATS AT PAGES 152 & 153, UNDER A ITOR'S FILE NUMBER 574870, RECORDS OF KITTITAS COUNTY, STATE OF WASHINGTON.

AND

LOTS A, B, C AND D OF THE WADE SHORT PLAT NO. 2 (SP-94-36) AS PER SHORT PLAT RECORDED IN BOOK D OF SHORT PLATS AT PAGES 154 & 155, UNDER AUDITOR'S FILE NUMBER 574871, RECORDS OF KITTITAS COUNTY, STATE OF WASHINGTON.

ALL IN THE SOUTHEAST QUARTER OF SECTION 1, TOWNSHIP 17 NORTH, RANGE 18 EAST, W.M., KITTITAS COUNTY, STATE OF WASHINGTON.

### SURVEY NOTES:

- 1. INSTRUMENT: USING A NIKON DTM-521 THREE SECOND TOTAL STATION WITH RESULTING CLOSURES EXCEEDING THE MINIMUM ACCURACY STANDARDS AS SET FORTH BY WAC 332-130.

  2. THE FOLLOWING RECORD OF SURVEY FILED WITH KITTITAS COUNTY, STATE OF WASHINGTON WAS USED TO CALCULATE OR ASCERTAIN THE BOUNDARY AS SHOWN HEREON... BOOK D OF SHORT PLATS, PAGES 152 & 153, AFN 574870 AND BOOK D OF SHORT PLATS, PAGES 154 & 155, AFN 574871. THE BASIS OF BEARINGS IS THE SAME AS THE AFOREMENTIONED RECORD OF SURVEYS.
- 3. THIS SURVEY MAY NOT SHOW ALL EASEMENTS WHICH MAY PERTAIN TO THIS PROPERTY.
  4. PER RCW 17.10.140 LANDOWNERS ARE RESPONSIBLE FOR CONTROLLING AND PREVENTING
  THE SPREAD OF NOXIOUS WEEDS. ACCORDINGLY, THE KITTITAS COUNTY NOXIOUS WEED
  BOARD RECOMMENDS IMMEDIATE RESEEDING OF AREAS DISTURBED BY DEVELOPMENT TO
  PRECLUDE THE PROLIFERATION OF NOXIOUS WEEDS.
- 5. MAINTENANCE OF THE ACCESS IS THE RESPONSIBILITY OF THE PROPERTY OWNERS WHO BENEFIT FROM ITS USE.
- 6. ANY FURTHER SUBDIVISION OR LOTS TO BE SERVED BY PROPOSED ACCESS MAY RESULT IN FURTHER ACCESS REQUIREMENTS. SEE SECTION 12.05 OF THE KITTITAS COUNTY ROAD STANDARDS.
- 7. ACCORDING TO KCRS 12.11.010, MAILBOX(S) SHALL BE "BREAK-AWAY" DESIGN AND BE APPROVED BY THE U.S. POSTAL SERVICE. SEE WSDOT STANDARD DRAWINGS H-12 SHEET 1-3.
- 8. THE PURPOSE OF THIS DOCUMENT IS TO PLAT LOTS 1, 2 & 3 OF SP-94-35, RECORDED IN BOOK D OF SHORT PLATS AT PAGES 152 & 153, AUDITOR'S FILE NUMBER 574870 AND LOTS A, B, C AND D OF SP-94-36, RECORDED IN BOOK D OF SHORT PLATS AT PAGES 154 & 155, AUDITOR'S FILE NUMBER 574871, RECORDS OF KITTITAS COUNTY, STATE OF WASHINGTON.

  9. THE SUBJECT PROPERTY IS WITHIN OR NEAR EXISTING AGRICULTURAL OR OTHER NATURAL RESOURCE AREAS ON WHIL A WRIETY OF ACTIVITIES MAY OCCUR THAT ARE NOT COMPATIBLE WITH RESIDENTIAL DEVELOPMENT FOR CERTAIN PERIODS OF VARYING DURATION. AGRICULTURAL OR OTHER NATURAL RESOURCE ACTIVITIES PERFORMED IN ACCORDANCE WITH COUNTY, STATE AND FEDERAL LAWS ARE NOT SUBJECT TO LEGAL ACTION AS PUBLIC NUISANCES. KITTITAS COUNTY HAS ADOPTED RIGHT TO FARM PROVISIONS CONTAINED IN THE SECTION 17.74 OF THE KITTITAS COUNTY ZONING CODE.

P-05-XX

RECEIVED

FEB 1 6 2005

FEB 22 2005

KITTITAS COUNTY

DEPT. OF PUBLIC WORKS

NOTE:

THE EXISTING UTILITIES AS SHOWN ARE ONLY APPROXIMATE AND ARE BASED ON THE BEST AVAILABLE INFORMATION. IT SHALL BE THE CONTRACTOR'S RESPONSIBILITY TO VERIFY THE SIZE, TYPE, LOCATION, AND DEPTH OF ALL EXISTING UTILITIES PRIOR TO STARTING CONSTRUCTION, AND INFORM THE DESIGN ENGINEER OF ANY DISCREPANCIES.

Call Before You DIg 1-800-553-4344

RECORDER S. CERTI	IFICATE
	day of
DAVID P. NELSON Surveyor's Name	
County Auditor	Deputy County Auditor

DEACEDIA AFETTION

SURVEYOR'S CERTIFICATE

This map correctly represents a survey made by me or under my direction in conformance with the requirements of the Survey Recording Act at the request of RICK WADE in DEC 20.04

Certificate No...18092

# P. NELLO OLI LAND CALL LAND EXPIRES: 7/20/06

# EASTSIDE CONSULTANTS, INC. ENGINEERS-SURVEYORS 214 PENNSYLVANIA AVE. CLE ELUM, WASHINGTON 98922

PHONE: [509]674-7433

674-7419

# VISTA VIEW ESTATES PTN. SE 1/4, SEC. 1, T.17N., R.18E., W.M. KITTITAS COUNTY, STATE OF WASHINGTON

DWN BY DATE JOB NO.

S.K./G.W. 02/05 04663

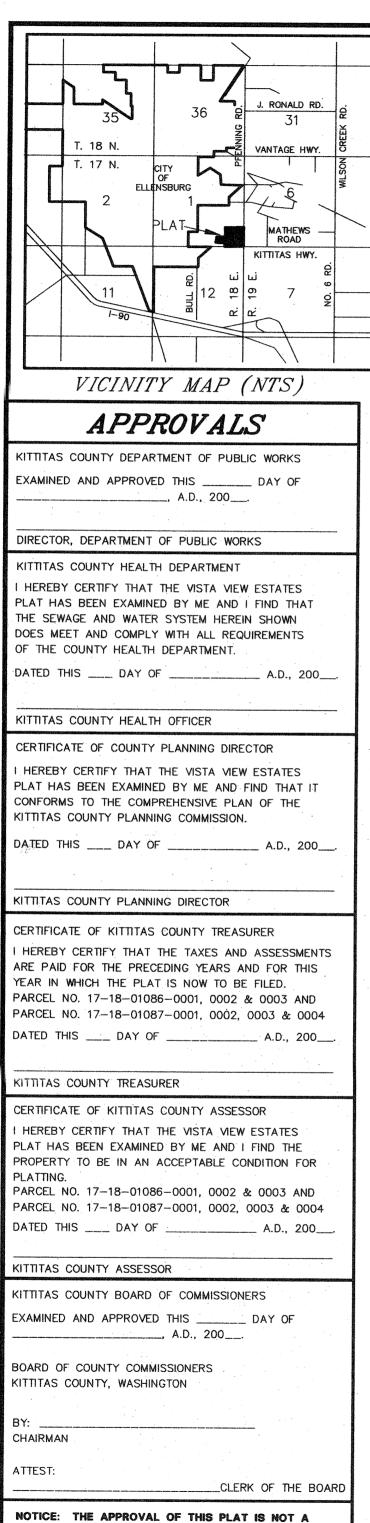
CHKD BY SCALE SHEET

D.NELSON 3 OF 3

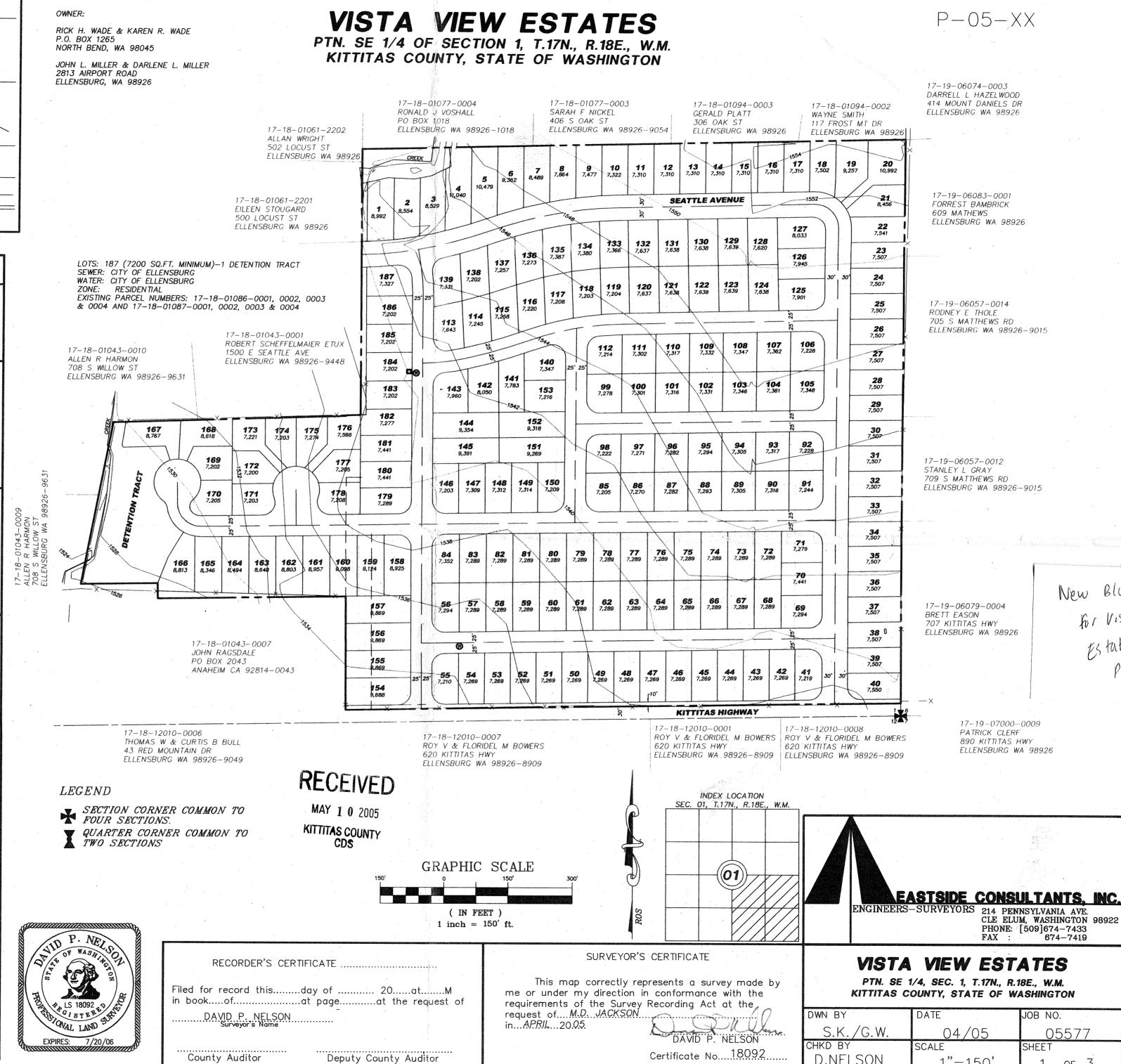
D.NELSON

1"=150

1 of 3



GUARANTEE THAT FUTURE PERMITS WILL BE GRANTED.



Deputy County Auditor



in book....of......at page......at the request of DAVID P. NELSON Surveyor's Name

Deputy County Auditor

County Auditor

This map correctly represents a survey made by me or under my direction in conformance with the requirements of the Survey Recording Act at the request of M.D. JACKSON in... APRIL... 2005.

Certificate No...18092

EASTSIDE CONSULTANTS. INC. ENGINEERS-SURVEYORS 214 PENNSYLVANIA AVE. CLE ELUM, WASHINGTON 98922

FAX:

PHONE: [509]674-7433 FAX: 674-7419

PTN. SE 1/4, SEC. 1, T.17N., R.18E., W.M. KITTITAS COUNTY, STATE OF WASHINGTON

JOB NO. DWN BY DATE S.K./G.W. 05577 04/05 CHKD BY SHEET SCALE D.NELSON 1"=100 of 3

DEDICATION	0N
------------	----

KNOW ALL MEN BY THESE PRESENTS THAT RICK H. WADE AND KAREN R. WADE, HUSBAND AND WIFE, OWNERS FEE SIMPLE OF THE HEREIN DESCRIBED REAL PROPERTY, DO HEREBY DECLARE, SUBDIVIDE AND PLAT AS HEREIN DESCRIBED.
IN WITNESS WHEREOF, WE HAVE SET OUR HANDS THIS DAY OF, A.D., 200_
RICK H. WADE KAREN R. WADE
ACKNOWLEDGEMENT
STATE OF WASHINGTON )  s.s.
COUNTY OF
On this day personally appeared before me
to me known to be the individuals described in and who executed the within and foregoing instrument, and acknowledged that signed the same as free and voluntary act and deed, for the uses and purposes therein mentioned.
GIVEN under my hand and official seal this day of, 20
Notary Public in and for the State of Washington, residing at
My appointment expires
DEDICATION
DEDICATION
KNOW ALL MEN BY THESE PRESENTS THAT JOHN L. MILLER AND DARLENE L. MILLER, HUSBAND AND WIFE, OWNERS FEE SIMPLE OF THE HEREIN DESCRIBED REAL PROPERTY, DO HEREBY DECLARE, SUBDIVIDE AND PLAT AS HEREIN DESCRIBED.
IN WITNESS WHEREOF, WE HAVE SET OUR HANDS THIS DAY OF,A.D., 200_
RICK H. WADE KAREN R. WADE
A CKNOW! EDGEMENT
ACKNOWLEDGEMENT
STATE OF WASHINGTON )
COUNTY OF
On this day personally appeared before me
to me known to be the individuals described in and who executed the within and foregoing instrument, and acknowledged that signed the same as free and voluntary act and deed, for the uses and purposes therein mentioned.
GIVEN under my hand and official seal this day of, 20
Notary Public in and for the State of Washington, residing at

PTN. SE 1/4 OF SECTION 1, T.17N., R.18E., W.M. KITTITAS COUNTY, STATE OF WASHINGTON

EXISTING LEGAL DESCRIPTION:

LOTS 1, 2 3 AND 4 OF THE WADE SHORT PLAT NO. 1 (SP-94-35) AS PER SHORT PLAT RECORDED IN BOOK D OF SHORT PLATS AT PAGES 152 & 153, UNDER AUDITOR'S FILE NUMBER 574870, RECORDS OF KITTITAS COUNTY, STATE OF WASHINGTON.

4 NT

LOTS A, B, C AND D OF THE WADE SHORT PLAT NO. 2 (SP-94-36) AS PER SHORT PLAT RECORDED IN BOOK D OF SHORT PLATS AT PAGES 154 & 155, UNDER AUDITOR'S FILE NUMBER 574871, RECORDS OF KITTITAS COUNTY, STATE OF WASHINGTON.

ALL IN THE SOUTHEAST QUARTER OF SECTION 1, TOWNSHIP 17 NORTH, RANGE 18 EAST. W.M., KITTITAS COUNTY, STATE OF WASHINGTON.

SURVEY NOTES:

1. INSTRUMENT: USING A NIKON DTM-521 THREE SECOND TOTAL STATION WITH RESULTING CLOSURES EXCEEDING THE MINIMUM ACCURACY STANDARDS AS SET FORTH BY WAC 332-130.
2. THE FOLLOWING RECORD OF SURVEY FILED WITH KITTITAS COUNTY, STATE OF WASHINGTON WAS USED TO CALCULATE OR ASCERTAIN THE BOUNDARY AS SHOWN HEREON... BOOK D OF SHORT PLATS, PAGES 152 & 153, AFN 574870 AND BOOK D OF SHORT PLATS, PAGES 154 & 155, AFN 574871. THE BASIS OF BEARINGS IS THE SAME AS THE AFOREMENTIONED RECORD OF SURVEYS.

3. THIS SURVEY MAY NOT SHOW ALL EASEMENTS WHICH MAY PERTAIN TO THIS PROPERTY.
4. PER RCW 17.10.140 LANDOWNERS ARE RESPONSIBLE FOR CONTROLLING AND PREVENTING THE SPREAD OF NOXIOUS WEEDS. ACCORDINGLY, THE KITTITAS COUNTY NOXIOUS WEED BOARD RECOMMENDS IMMEDIATE RESEEDING OF AREAS DISTURBED BY DEVELOPMENT TO PRECLUDE THE PROLIFERATION OF NOXIOUS WEEDS.

5. MAINTENANCE OF THE ACCESS IS THE RESPONSIBILITY OF THE PROPERTY OWNERS WHO BENEFIT FROM ITS USE.

6. ANY FURTHER SUBDIVISION OR LOTS TO BE SERVED BY PROPOSED ACCESS MAY RESULT IN FURTHER ACCESS REQUIREMENTS. SEE SECTION 12.05 OF THE KITTITAS COUNTY ROAD STANDARDS.

7. ACCORDING TO KCRS 12.11.010, MAILBOX(S) SHALL BE "BREAK-AWAY" DESIGN AND BE APPROVED BY THE U.S. POSTAL SERVICE. SEE WSDOT STANDARD DRAWINGS H-12 SHEET

8. THE PURPOSE OF THIS DOCUMENT IS TO PLAT LOTS 1, 2, 3 & 4 OF SP-94-35, RECORDED IN BOOK D OF SHORT PLATS AT PAGES 152 & 153, AUDITOR'S FILE NUMBER 574870 AND LOTS A, B, C AND D OF SP-94-36, RECORDED IN BOOK D OF SHORT PLATS AT PAGES 154 & 155, AUDITOR'S FILE NUMBER 574871, RECORDS OF KITTITAS COUNTY, STATE OF WASHINGTON. 9. THE SUBJECT PROPERTY IS WITHIN OR NEAR EXISTING AGRICULTURAL OR OTHER NATURAL RESOURCE AREAS ON WHICH A VARIETY OF ACTIVITIES MAY OCCUR THAT ARE NOT COMPATIBLE WITH RESIDENTIAL DEVELOPMENT FOR CERTAIN PERIODS OF VARYING DURATION. AGRICULTURAL OR OTHER NATURAL RESOURCE ACTIVITIES PERFORMED IN ACCORDANCE WITH COUNTY, STATE AND FEDERAL LAWS ARE NOT SUBJECT TO LEGAL ACTION AS PUBLIC NUISANCES. KITTITAS COUNTY HAS ADOPTED RIGHT TO FARM PROVISIONS CONTAINED IN THE SECTION 17.74 OF THE KITTITAS COUNTY ZONING CODE.

### RECEIVED

MAY 1 0 2005
KITTITAS COUNTY

### NOTE:

THE EXISTING UTILITIES AS SHOWN ARE ONLY APPROXIMATE AND ARE BASED ON THE BEST AVAILABLE INFORMATION. IT SHALL BE THE CONTRACTOR'S RESPONSIBILITY TO VERIFY THE SIZE, TYPE, LOCATION, AND DEPTH OF ALL EXISTING UTILITIES PRIOR TO STARTING CONSTRUCTION, AND INFORM THE DESIGN ENGINEER OF ANY DISCREPANCIES.

Call Before You Dig 1-800-553-4344

RECORDER'S CERTI	FICATE
Filed for record this	day of
County Auditor	Deputy County Auditor
SURVEYO	DR'S CERTIFICATE

This map correctly represents a survey made by me or under my direction in conformance with the requirements of the Survey Recording Act at the request of M.D. JACKSON


in...APRIL..2005.

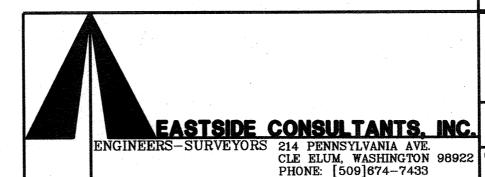
DAVID P. NELSON Certificate No. 18092

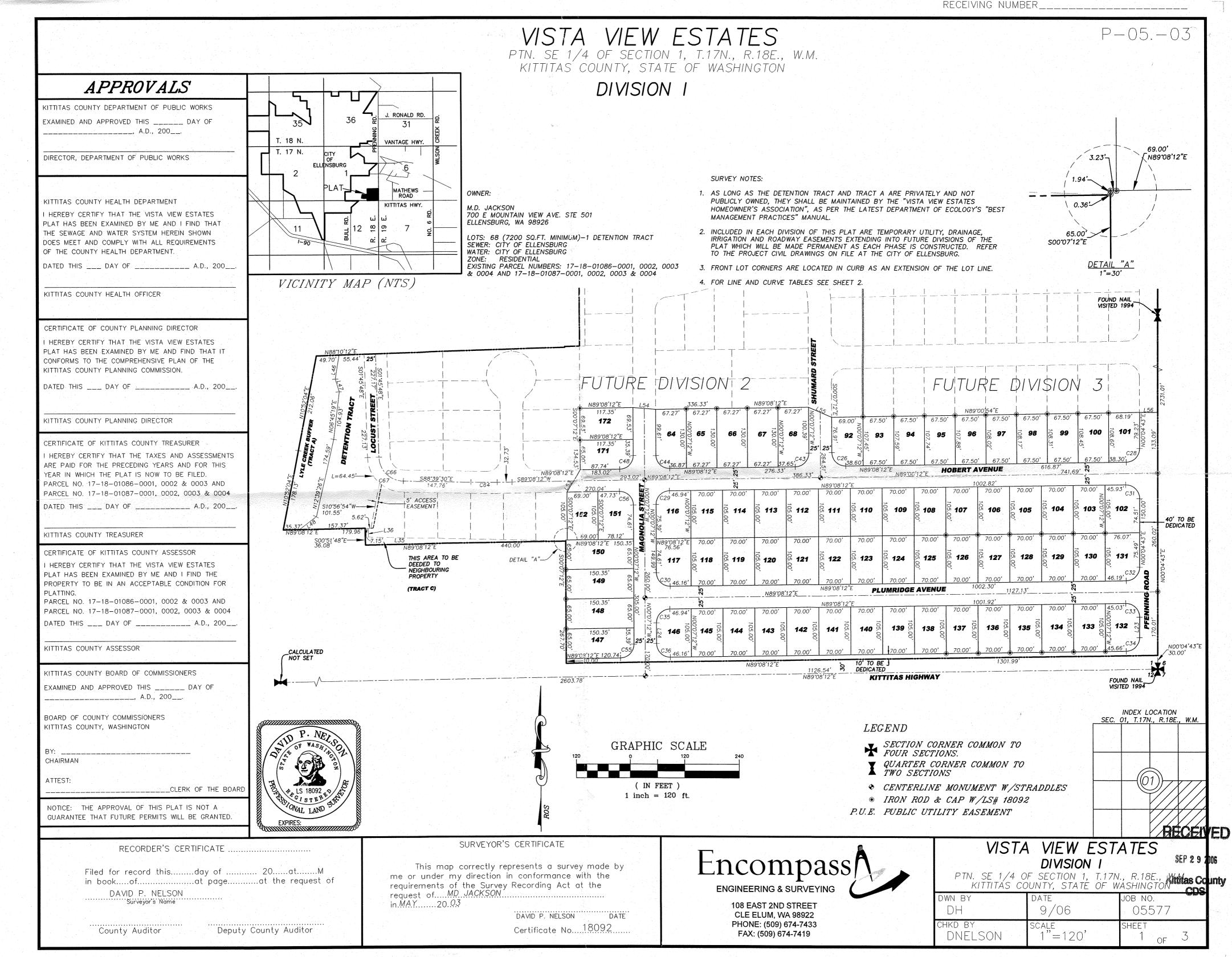
### **VISTA VIEW ESTATES**

PTN. SE 1/4, SEC. 1, T.17N., R.18E., W.M. KITTITAS COUNTY, STATE OF WASHINGTON

DWN BY	DATE	JOB NO.
S.K./G.W.	04/05	05577
CHKD BY	SCALE	SHEET
D.NELSON		3 OF 3
		,







PTN. SE 1/4 OF SECTION 1, T.17N., R.18E., W.M. KITTITAS COUNTY, STATE OF WASHINGTON

### DIVISION I

LEGAL DESCRIPTION FOR VISTA VIEW ESTATES DIVISION 1

THAT PORTION OF THE SOUTHEAST QUARTER OF SECTION 1, TOWNSHIP 17 NORTH, RANGE 18 EAST WHICH IS BOUNDED BY A LINE DESCRIBED AS FOLLOWS:

BEGINNING AT THE SOUTHEAST CORNER OF SAID SECTION 1; THENCE NORTH 00°04'43" EAST, 30.00 FEET, ALONG THE EAST BOUNDARY LINE OF SAID SECTION 1, TO A POINT ON THE NORTH RIGHT-OF-WAY BOUNDARY LINE OF THE KITTITAS HIGHWAY AND THE TRUE POINT OF BEGINNING OF SAID LINE; THENCE CONTINUING ALONG SAID EAST BOUNDARY LINE, NORTH 00°04'43" EAST, 563.12 FEET; THENCE SOUTH 89°55'17" WEST, 40.00 FEET; THENCE SOUTH 89°00'54" WEST, 677.19 FEET; THENCE NORTH 66°19'28" WEST, 54.65 FEET; THENCE SOUTH 89°08'12" WEST, 336.35 FEET; THENCE NORTH 85°40'53" WEST, 50.15 FEET; THENCE SOUTH 89°08'12" WEST, 117.35 FEET; THENCE SOUTH 00°07'12" EAST, 134.53 FEET; THENCE SOUTH 30°26'51" WEST, 58.52 FEET; THENCE SOUTH 00°07'12" EAST, 105.00 FEET; THENCE SOUTH 89°08'12" WEST, 3.23 FEET; THENCE SOUTH 00°07'12" EAST, 270.00 FEET, MORE OR LESS, TO A POINT ON SAID NORTH RIGHT-OF-WAY BOUNDARY LINE; THENCE NORTH 89°08'12" EAST, ALONG SAID NORTH RIGHT-OF-WAY BOUNDARY LINE, 1301.99 FEET, MORE OR LESS, TO THE TRUE POINT OF BEGINNING AND TERMINUS OF SAID LINE.

CONTAINING 16.11 ACRES

NORTH, RANGE	18 EAST,	THAT PORTION	OF THE

THAT PORTION OF THE SOUTHEAST QUARTER OF SECTION 1, TOWNSHIP 17 NORTH, RANGE 18 EAST, WHICH IS BOUNDED BY A LINE DESCRIBED AS FOLLOWS:

BEGINNING AT THE SOUTHEAST CORNER OF SAID SECTION 1; THENCE NORTH 00'04'43" EAST, 30.00 FEET, ALONG THE EAST BOUNDARY LINE OF SAID SECTION 1, TO A POINT ON THE NORTH RIGHT-OF-WAY BOUNDARY LINE OF THE KITTITAS HIGHWAY; THENCE SOUTH 89'08'12" WEST, ALONG SAID NORTH RIGHT-OF-WAY BOUNDARY LINE, 1301.99 FEET; THENCE NORTH 00'07'12" WEST, 267.70 FEET; THENCE SOUTH 89'08'12" WEST, 440.00 FEET; THENCE NORTH 00'51'48" WEST, 36.08 FEET TO THE TRUE POINT OF BEGINNING OF SAID LINE; THENCE SOUTH 89'08'12" WEST, 179.96 FEET; THENCE NORTH 10'52'04" EAST, 390.19 FEET; THENCE NORTH 88'10'12" EAST, 105.14 FEET; THENCE SOUTH 01'45'48" EAST, 227.13 FEET, TO THE BEGINNING OF A CURVE TO THE LEFT HAVING A RADIUS OF 80.00 FEET; THENCE ALONG SAID CURVE TO THE LEFT AN ARC LENGTH OF 64.45 FEET, THROUGH A CENTRAL ANGLE OF 46'09'38"; THENCE SOUTH 10'56'54" WEST, 101.55 FEET; THENCE SOUTH 89'08'12" WEST, 12.77 FEET, MORE OR LESS, TO THE TRUE POINT OF BEGINNING AND TERMINUS OF

CONTAINING 1.34 ACRES

LEGAL DESCRIPTION FOR VISTA VIEW ESTATES

DETENTION TRACT & TRACT A


BACKFLOW PREVENTION:
IN LIEU OF REQUIRING A BACKFLOW ASSEMBLY AT THE SERVICE ENTRANCE ON LOTS 64 THROUGH 68, 92 THROUGH 152, 171 AND 172 OF VISTA VIEW ESTATES ESTATES — DIVISION 1 PLAT, THE OWNER AGREES NOT TO INTERCONNECT, IN ANY FASHION, HIS/HER PRIVATE AUXILIARY WATER SYSTEM, AND TO DO NOTHING THAT WOULD LEAD TO THE OCCURRENCE OF A BACKFLOW EVENT. A CROSS CONNECTION IS A DIRECT LINK BETWEEN DOMESTIC WATER LINES AND A CONTAMINATED SOURCE. DECREASED PRESSURE ON THE PURVEYOR'S SIDE OF THE WATER METER MAY LEAD TO A BACKFLOW PROBLEM, AND THIS IS NOT ALLOWED PER WAC—246—290—490. OWNER FURTHER AGREES TO ACCEPT FULL LEGAL RESPONSIBILITY FOR ALL DAMAGES INCURRED AS A RESULT OF ANY SUCH CROSS CONNECTION, INCLUDING BACKFLOW EVENTS. THE OWNER ACKNOWLEDGES THAT HE/SHE HAS BEEN INFORMED BY THE CITY OF ELLENSBURG OF BACKFLOW PROTECTION REQUIREMENTS AND THE CONSEQUENCES OF A BACKFLOW EVENT.

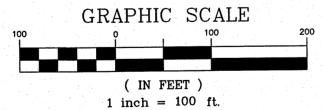
#### PRIVATE PLAT NOTE:

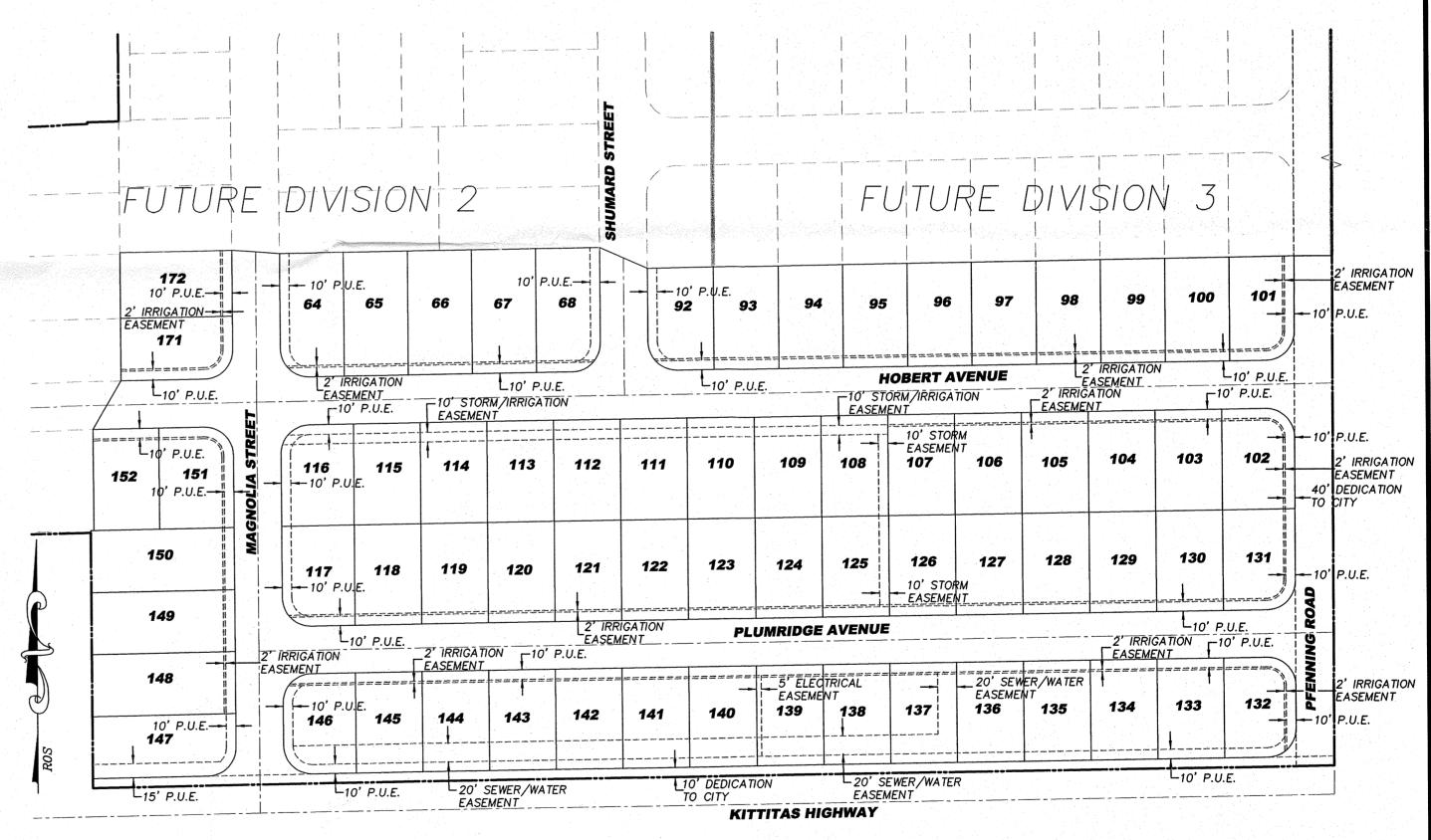
PURCHASERS OF PROPERTY IN THE VISTA VIEW ESTATES — DIVISION 1 PLAT, A SINGLE FAMILY NEIGHBORHOOD, ACKNOWLEDGE, AS AN ASPECT OF PROPERTY OWNERSHIP, THAT THEY ARE PURCHASING PROPERTY IN A PLANNED COMMUNITY. THIS PLANNED COMMUNITY WILL HAVE A DIVERSITY OF HOUSING TYPES AND LAND USES INCLUDING, BUT NOT LIMITED TO, HOUSING OF DIFFERENT CONFIGURATIONS, ATTACHED AND DETACHED, SINGLE AND MULTI-STORY, RENTAL AND PERMANENT RESIDENCES.

	LINE TABLE	
LINE	BEARING	DISTANCE
L23	N00°04'43"E	45.00
L24	N00°07'12"W	44.99
L35	S88*39'30"E	433.18
L36	S00'51'48"E	19.05
L46	N08*58'26"E	53.57
L47	N17°18'35"W	29.66
L48	N52 <b>:</b> 59'00"E	47.28
 L53	N30°26'51"E	58.52
L54	S85°40'53"E	50.15
L55	S66°19'28"E	54.65
L56	S89°55'17"E	40.00

	CURVE	TABLE	
CURVE	LENGTH	RADIUS	DELTA
C26	47.51	30.00	90°44'37"
C28	46.63	30.00	89°03'29"
C29	46.73	30.00	89°15'23"
C30	47.51	30.00	90°44'37"
C31	47.62	30.00	90°56'31"
C32	46.63	30.00	89°03'29"
C33	47.62	30.00	90°56′31"
C34	46.63	30.00	89°03'29"
C35	46.73	30.00	8915'23"
C36	47.51	30.00	90°44'37"
C43	46.73	30.00	8915'23"
C44	47.51	30.00	90°44'37"
C48	46.73	30.00	8915'23"
C55	46.73	30.00	89°15'23"
C56	47.51	30.00	90°44′37"
C64	57.73	1500.00	21219"
C66	83.41	55.00	86*53'42"
C67	121.33	80.00	86°53'42"







### RECORDER'S CERTIFICATE .

County Auditor

Deputy County Auditor

### SURVEYOR'S CERTIFICATE

This map correctly represents a survey made by me or under my direction in conformance with the requirements of the Survey Recording Act at the request of MD JACKSON in MAY 20.03

DAVID P. NELSON DATE
Certificate No...18092.....



108 EAST 2ND STREET CLE ELUM, WA 98922 PHONE: (509) 674-7433 FAX: (509) 674-7419

### VISTA VIEW ESTATES DIVISION I

PTN. SE 1/4 OF SECTION 1, T.17N., R.18E., W.M. KITTITAS COUNTY, STATE OF WASHINGTON

DWN BY	DATE	JOB NO.	
 DH	9/06	05577	
CHKD BY	SCALE	SHEET	
DNELSON	1"=100	2 <sub>OF</sub> 3	

PTN. SE 1/4 OF SECTION 1, T.17N., R.18E., W.M. KITTITAS COUNTY, STATE OF WASHINGTON

### DIVISION I

### DEDICATION KNOW ALL MEN BY THESE PRESENT That we, the undersigned people with interest in the herein described property, do hereby declare subdivide and plat as herein described, and dedicate to the use of the public forever all roads, streets, avenues, places or whatever public property shown hereon. IN WITNESS WHEREOF, We have set our hands and seals. MICHAEL D. JACKSON - MANAGING MEMBER M D JACKSON CO. ACKNOWLEDGEMENT STATE OF WASHINGTON ) COUNTY OF \_\_\_\_\_ ) s.s. On this \_\_\_\_\_day of \_\_\_\_ before me, the undersigned, a Notary Public in and for the State of Washington, duly commissioned and sworn, personally appeared to me known to be the \_\_\_\_\_ and \_\_\_\_\_Secretary, respectively, of \_\_\_\_\_\_ the corporation that executed the foregoing instrument, and acknowledged the said instrument to be the free and voluntary act and deed of said corporation, for the uses and purposes therein mentioned, and on oath stated that \_\_\_\_\_authorized to execute the said instrument and that the seal affixed (if any) is the corporate seal of Witness my hand and official seal hereto affixed the day and year first Notary Public in and for the State of Washington, residing at \_\_\_\_\_\_ My appointment expires \_\_\_\_\_\_ DEDICATION KNOW ALL MEN BY THESE PRESENT That we, the undersigned people with interest in the herein described property, do hereby declare subdivide and plat as herein described, and dedicate to the use of the public forever all roads, streets, avenues, places or whatever public property shown hereon. IN WITNESS WHEREOF, We have set our hands and seals. CASCADE VIEW, INC. ACKNOWLEDGEMENT STATE OF WASHINGTON ) COUNTY OF \_\_\_\_\_ ) s.s. \_\_\_day of \_\_\_\_\_ before me, the undersigned, a Notary Public in and for the State of Washington, duly commissioned and sworn, personally appeared \_\_\_\_\_\_ to me known to be the \_\_\_\_\_ \_\_\_\_\_\_Secretary, respectively, of \_\_\_\_\_\_ the corporation that executed the foregoing instrument, and acknowledged the said instrument to be the free and

voluntary act and deed of said corporation, for the uses and purposes therein

Witness my hand and official seal hereto affixed the day and year first

RECORDER'S CERTIFICATE .....

said instrument and that the seal affixed (if any) is the corporate seal of

mentioned, and on oath stated that \_\_\_\_\_authorized to execute the

Notary Public in and for the State of Washington, residing at \_\_\_\_\_

Deputy County Auditor

My appointment expires \_\_\_\_\_

\_\_\_day of \_\_\_\_ before me, the undersigned, a Notary Public in and for the State of Washington, duly commissioned and sworn, personally appeared \_\_\_\_\_ to me known to be the \_\_\_\_\_\_Secretary, respectively, of \_\_\_\_\_ the corporation that executed the foregoing instrument, and acknowledged the said instrument to be the free and voluntary act and deed of said corporation, for the uses and purposes therein mentioned, and on oath stated that \_\_\_\_\_authorized to execute the said instrument and that the seal affixed (if any) is the corporate seal of Witness my hand and official seal hereto affixed the day and year first Notary Public in and for the State of Washington, residing at \_\_\_\_\_ My appointment expires \_\_ DEDICATION KNOW ALL MEN BY THESE PRESENT That we, the undersigned people with interest in the herein described property, do hereby declare subdivide and plat as herein described, and dedicate to the use of the public forever all roads, streets, avenues, places or whatever public property shown hereon. IN WITNESS WHEREOF. We have set our hands and seals. JOHN L. MILLER DARLENE L. MILLER ACKNOWLEDGEMENT STATE OF WASHINGTON ) COUNTY OF \_\_\_\_\_ ) s.s. \_\_\_day of \_\_\_\_\_ before me, the undersigned, a Notary Public in and for the State of Washington, duly commissioned and sworn, personally appeared \_\_\_\_\_ to me known to be the \_\_\_\_\_ \_\_\_\_Secretary, respectively, of \_\_\_\_\_ the corporation that executed the foregoing instrument, and acknowledged the said instrument to be the free and

EXISTING LEGAL DESCRIPTION:

LOTS 1, 2 3 AND 4 OF THE WADE SHORT PLAT NO. 1 (SP-94-35) AS PER SHORT PLAT RECORDED IN BOOK D OF SHORT PLATS AT PAGES 152 & 153, UNDER AUDITOR'S FILE NUMBER 574870, RECORDS OF KITTITAS COUNTY, STATE OF WASHINGTON.

LOTS A, B, C AND D OF THE WADE SHORT PLAT NO. 2 (SP-94-36) AS PER SHORT PLAT RECORDED IN BOOK D OF SHORT PLATS AT PAGES 154 & 155, UNDER AUDITOR'S FILE NUMBER 574871, RECORDS OF KITTITAS COUNTY, STATE OF WASHINGTON.

ALL IN THE SOUTHEAST QUARTER OF SECTION 1, TOWNSHIP 17 NORTH, RANGE 18 EAST, W.M., KITTITAS COUNTY, STATE OF WASHINGTON.

### SURVEY NOTES:

1. INSTRUMENT: USING A NIKON DTM-521 THREE SECOND TOTAL STATION WITH RESULTING CLOSURES EXCEEDING THE MINIMUM ACCURACY STANDARDS AS SET FORTH BY WAC 332-130.

2. THE FOLLOWING RECORD OF SURVEY FILED WITH KITTITAS COUNTY, STATE OF WASHINGTON WAS USED TO CALCULATE OR ASCERTAIN THE BOUNDARY AS SHOWN HEREON... BOOK D OF SHORT PLATS, PAGES 152 & 153, AFN 574870 AND BOOK D OF SHORT PLATS, PAGES 154 & 155, AFN 574871. THE BASIS OF BEARINGS IS THE SAME AS THE AFOREMENTIONED RECORD OF SURVEYS.

3. THIS SURVEY MAY NOT SHOW ALL EASEMENTS WHICH MAY PERTAIN TO THIS


4. PER RCW 17.10.140 LANDOWNERS ARE RESPONSIBLE FOR CONTROLLING AND PREVENTING THE SPREAD OF NOXIOUS WEEDS. ACCORDINGLY, THE KITTITAS COUNTY NOXIOUS WEED BOARD RECOMMENDS IMMEDIATE RESEEDING OF AREAS DISTURBED BY DEVELOPMENT TO PRECLUDE THE PROLIFERATION OF NOXIOUS WEEDS.

5. MAINTENANCE OF THE ACCESS IS THE RESPONSIBILITY OF THE PROPERTY OWNERS WHO BENEFIT FROM ITS USE.

6. ANY FURTHER SUBDIVISION OR LOTS TO BE SERVED BY PROPOSED ACCESS MAY RESULT IN FURTHER ACCESS REQUIREMENTS. SEE SECTION 12.05 OF THE KITTITAS COUNTY ROAD STANDARDS.

7. ACCORDING TO KCRS 12.11.010, MAILBOX(S) SHALL BE "BREAK-AWAY" DESIGN AND BE APPROVED BY THE U.S. POSTAL SÉRVICE. SEE WSDOT STANDARD DRAWINGS H-12 SHEET 1-3.

8. THE PURPOSE OF THIS DOCUMENT IS TO PLAT LOTS 1, 2, 3 & 4 OF SP-94-35, RECORDED IN BOOK D OF SHORT PLATS AT PAGES 152 & 153, AUDITOR'S FILE NUMBER 574870 AND LOTS A, B, C AND D OF SP-94-36, RECORDED IN BOOK D OF SHORT PLATS AT PAGES 154 & 155, AUDITOR'S FILE NUMBER 574871, RECORDS OF KITTITAS COUNTY, STATE OF WASHINGTON. 9. THE SUBJECT PROPERTY IS WITHIN OR NEAR EXISTING AGRICULTURAL OR OTHER NATURAL RESOURCE AREAS ON WHICH A VARIETY OF ACTIVITIES MAY OCCUR THAT ARE NOT COMPATIBLE WITH RESIDENTIAL DEVELOPMENT FOR CERTAIN PERIODS OF VARYING DURATION. AGRICULTURAL OR OTHER NATURAL RESOURCE ACTIVITIES PERFORMED IN ACCORDANCE WITH COUNTY, STATE AND FEDERAL LAWS ARE NOT SUBJECT TO LEGAL ACTION AS PUBLIC NUISANCES.
KITTITAS COUNTY HAS ADOPTED RIGHT TO FARM PROVISIONS CONTAINED IN THE SECTION 17.74 OF THE KITTITAS COUNTY ZONING CODE.



### SURVEYOR'S CERTIFICATE

This map correctly represents a survey made by me or under my direction in conformance with the in book....of......at page......at the request of requirements of the Survey Recording Act at the request of ... MD JACKSON. in MAY.....20.03

DEDICATION

FRONTIER BANK

ACKNOWLEDGEMENT

STATE OF WASHINGTON )

COUNTY OF \_\_\_\_\_ ) s.s.

KNOW ALL MEN BY THESE PRESENT

public property shown hereon.

That we, the undersigned people with interest in the

herein described property, do hereby declare subdivide

IN WITNESS WHEREOF, We have set our hands and seals.

and plat as herein described, and dedicate to the use of the

public forever all roads, streets, avenues, places or whatever

DAVID P. NELSON Certificate No...18092...

voluntary act and deed of said corporation, for the uses and purposes therein

mentioned, and on oath stated that \_\_\_\_\_authorized to execute the said instrument and that the seal affixed (if any) is the corporate seal of

Notary Public in and for the State of

Washington, residing at \_\_\_\_\_ My appointment expires \_\_\_\_\_

Witness my hand and official seal hereto affixed the day and year first

Encompass **ENGINEERING & SURVEYING** 108 EAST 2ND STREET CLE ELUM, WA 98922

PHONE: (509) 674-7433 FAX: (509) 674-7419

### VISTA VIEW ESTATES DIVISION I

PTN. SE 1/4 OF SECTION 1, T.17N., R.18E., W.M.

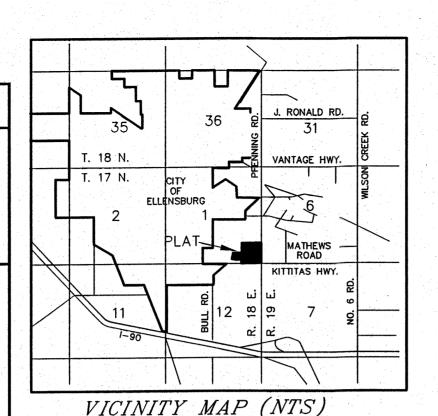
KITITAS COUNTY, STATE OF WASHINGTON		
DWN BY	DATE	JOB NO.
DH .	9/06	05577
CHKD BY	SCALE	SHEET
DNELSON	N.T.S.	3 of 3

\* H7 02/ 02623/ 03m/m/V 0223- ED1/9m/F 0/50/0008 3-00-13 PM

said corporation.

DAVID P. NELSON Surveyor's Name

County Auditor



PTN. SE 1/4 OF SECTION 1, T.17N., R.18E., W.M. KITTITAS COUNTY, STATE OF WASHINGTON

> **DIVISION 4** A PLAT ALTERATION

SURVEY NOTES:

1. AS LONG AS THE STORM DRAIN DETENTION AREAS ARE PRIVATELY AND NOT PUBLICLY OWNED, IT WILL BE OPERATED AND MAINTAINED BY MDJ DEVELOPMENT, INC. UNTIL THE DECLARATION AND COVENANTS FOR THE VISTA VIEW ESTATES IS RECORDED AT WHICH TIME THE HOMEOWNERS ASSOCIATION WILL ASSUME OPERATION AND MAINTENANCE RESPONSIBILITIES. IF MDJ DEVELOPMENT, INC. OR HOMEOWNERS ASSOCIATION FAIL IN THEIR RESPONSIBILITIES TO OPERATE AND MAINTAIN PER THE REQUIREMENTS OF THE PLAT OR SHOULD THESE ENTITIES DISSOLVE. THE OPERATION AND MAINTENANCE OF THIS REQUIREMENT SHALL BECOME THE RESPONSIBILITY OF THE OWNERS OF LOTS 64 through 68, 92 through 107, 126 through 137, 147 through 152, 171 AND 172, AND THE OWNER(S) OF DIVISION 4 SHOWN HEREON. SAID OPERATION AND MAINTENANCE TO BE IN ACCORDANCE WITH THE PERTINENT DEPARTMENT OF ECOLOGY "BEST MANAGEMENT PRACTICES" MANUAL.

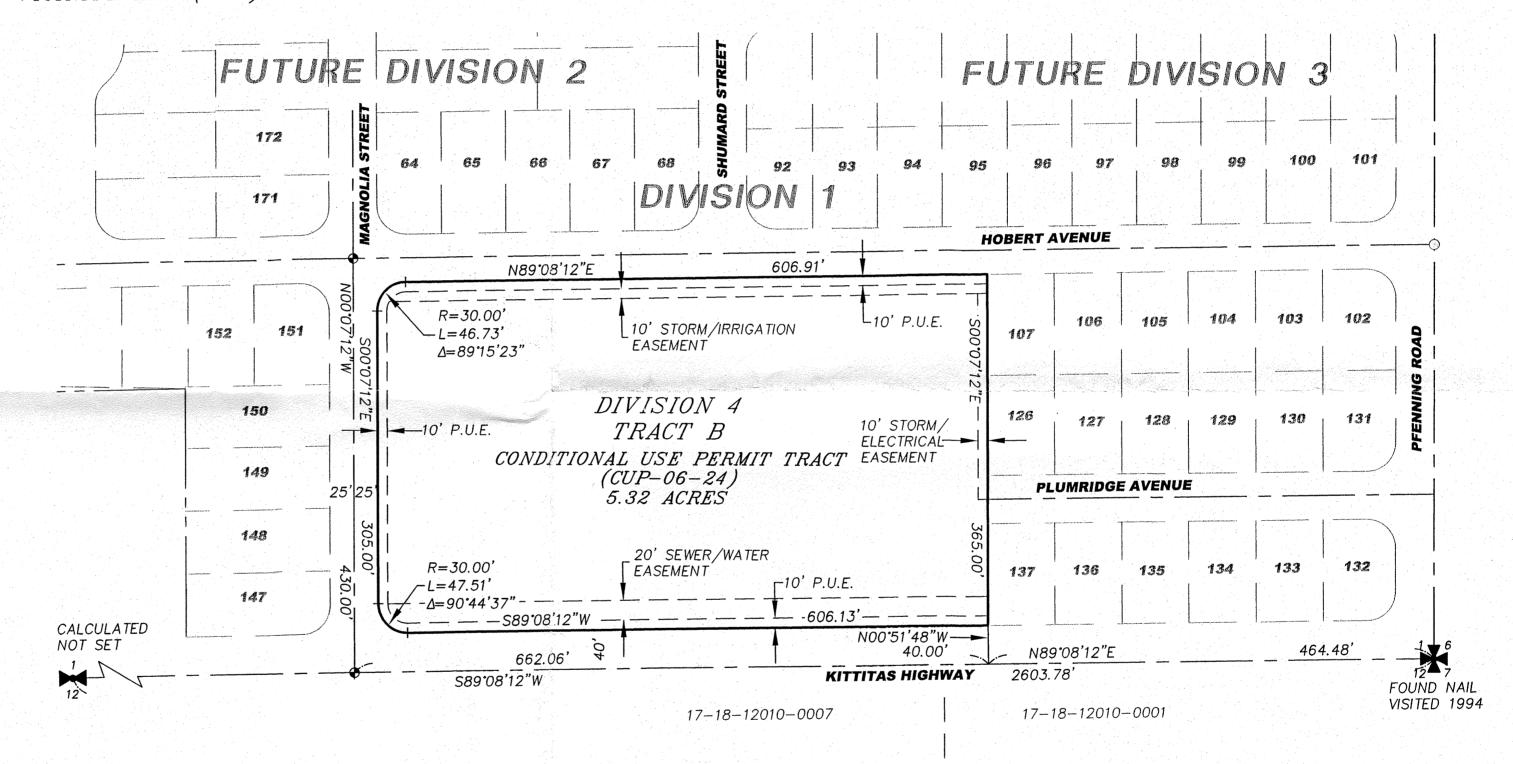
P - 07 - 47

2. THE MAINTENANCE OF KITTITAS HIGHWAY SWALE SHALL BE THE RESPONSIBILITY OF LOTS 132 through 137, 147 AND THE OWNER(S) OF DIVISION 4 LOTS FRONTING THE SAID SWALE AS SHOWN HEREON. SAID OPERATION AND MAINTENANCE TO BE IN ACCORDANCE WITH THE PERTINENT DEPARTMENT OF ECOLOGY "BEST MANAGEMENT PRACTICES" MANUAL.

3. INCLUDED IN EACH DIVISION OF THIS PLAT ARE TEMPORARY UTILITY, DRAINAGE, IRRIGATION AND ROADWAY EASEMENTS EXTENDING INTO FUTURE DIVISIONS OF THE PLAT WHICH WILL BE MADE PERMANENT AS EACH PHASE IS CONSTRUCTED. REFER TO THE PROJECT CIVIL DRAWINGS ON FILE AT THE CITY OF ELLENSBURG.

4. FRONT LOT CORNERS ARE LOCATED IN CURB AS AN EXTENSION OF THE LOT LINE.

5. ACCESS TO TRACT B WILL BE VIA MAGNOLIA STREET AND HOBART AVENUE.



GISTER ONAL LAND EXPIRES: 7/20/08

GRAPHIC SCALE ( IN FEET ) 1 inch = 100 ft.

OWNER:

CORPORATION OF THE PRESIDING BISHOP OF THE CHURCH OF JESUS CHRIST OF LATTER-DAY SAINTS. A UTAH CORPORATION 50 E N TEMPLE ST 22ND FL SALT LAKE CITY, UTAH 84150

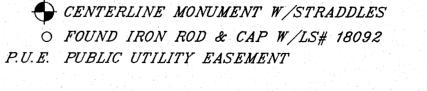
LOTS: 1 LOT (5.32 ACRES) SEWER: CITY OF ELLENSBURG WATER: CITY OF ELLENSBURG ZONE: RESIDENTIAL EXISTING PARCEL NUMBER: 17-18-01086-0004 (663537)

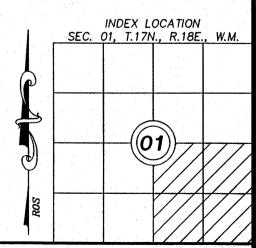
LEGEND

SECTION CORNER COMMON TO FOUR SECTIONS.

QUARTER CORNER COMMON TO TWO SECTIONS

O FOUND IRON ROD & CAP W/LS# 18092





RECORDER'S CERTIFICATE

CLERK OF THE BOARD

Filed for record this......day of ........... 20.....at......M in book....of......at page.....at the request of DAVID P. NELSON Surveyor's Name

County Auditor

APPROVALS

HEREBY CERTIFY THAT THE VISTA VIEW ESTATES DIV. 4 PLAT HAS BEEN EXAMINED BY ME AND I FIND THAT THE SEWAGE AND WATER SYSTEM HEREIN SHOWN

DATED THIS \_\_\_\_ DAY OF \_\_\_\_\_ A.D., 200\_\_

I HEREBY CERTIFY THAT THE VISTA VIEW ESTATES DIV. 4 PLAT HAS BEEN EXAMINED BY ME AND FIND THAT IT CONFORMS TO THE COMPREHENSIVE PLAN OF THE

DATED THIS \_\_\_\_ DAY OF \_\_\_\_\_ A.D., 200\_\_\_

I HEREBY CERTIFY THAT THE TAXES AND ASSESSMENTS

DATED THIS \_\_\_\_ DAY OF \_\_\_\_\_ A.D., 200\_\_

ARE PAID FOR THE PRECEDING YEARS AND FOR THIS YEAR IN WHICH THE PLAT IS NOW TO BE FILED. PARCEL NO. 17-18-01086-0004 (663537)

DOES MEET AND COMPLY WITH ALL REQUIREMENTS

KITTITAS COUNTY DEPARTMENT OF PUBLIC WORKS

EXAMINED AND APPROVED THIS \_\_\_\_\_ DAY OF

\_\_\_\_\_, A.D., 200\_\_\_.

KITTITAS COUNTY ENGINEER

KITTITAS COUNTY HEALTH DEPARTMENT

OF THE COUNTY HEALTH DEPARTMENT.

KITTITAS COUNTY HEALTH OFFICER

CERTIFICATE OF COUNTY PLANNING DIRECTOR

KITTITAS COUNTY PLANNING COMMISSION.

KITTITAS COUNTY PLANNING DIRECTOR

CERTIFICATE OF KITTITAS COUNTY TREASURER

Deputy County Auditor

SURVEYOR'S CERTIFICATE

This map correctly represents a survey made by me or under my direction in conformance with the 

Certificate No...18092



108 EAST 2ND STREET CLE ELUM, WA 98922 PHONE: (509) 674-7433 FAX: (509) 674-7419

### **VISTA VIEW ESTATES** DIVISION 4 - A PLAT ALTERATION

PTN. SE 1/4 OF SECTION 1, T.17N., R.18E., W.M.

KITTIAS COUNTY, STATE OF WASHINGTON		
DWN BY	DATE	JOB NO.
D.H./G.W.	10/06	05577
CHKD BY	SCALE	SHEET
D. NELSON	1"=100'	1 of 2



# MITTITAS COUNTY COS

### VISTA VIEW ESTATES

PTN. SE 1/4 OF SECTION 1, T.17N., R.18E., W.M. KITTITAS COUNTY, STATE OF WASHINGTON

# **DIVISION 4**A PLAT ALTERATION

### **DEDICATION**

KNOW ALL MEN BY THESE PRESENT
That we, the undersigned people with interest in the herein described property, do hereby declare subdivide and plat as herein described, and dedicate to the use of the public forever all roads, streets, avenues, places or whatever public property shown hereon.

IN WITNESS WHEREOF, We have set our hands and seals.

CORPORATION OF THE PRESIDING BISHOP OF THE CHURCH OF JESUS CHRIST OF LATTER-DAY SAINTS, A UTAH CORPORATION

#### ACKNOWLEDGEMENT

said corporation.

STATE (	OF W	/ASH	IING	TON	)
COUNTY	OF				) s.s

Witness my hand and official seal hereto affixed the day and year first

Notary Public in and for	the Stat	e of	
Washington, residing at			_
My appointment expires			_

### EXISTING LEGAL DESCRIPTION:

THAT PORTION OF THE SOUTHEAST QUARTER OF SECTION 1, TOWNSHIP 17 NORTH, RANGE 18 EAST, WHICH IS BOUNDED BY A LINE DESCRIBED AS FOLLOWS:

BEGINNING AT THE SOUTHEAST CORNER OF SAID SECTION 1; THENCE SOUTH 89°08'12" WEST, ALONG THE SOUTHERN BOUNDARY LINE OF SAID SOUTHEAST QUARTER, 464.48 FEET; THENCE NORTH 00°51'48" WEST, 40.00 FEET, TO THE TRUE POINT OF BEGINNING OF SAID LINE; THENCE SOUTH 89°08'12" WEST, PARALLEL WITH THE SOUTHERN BOUNDARY LINE OF SAID SOUTHEAST QUARTER, 606.13 FEET, TO THE BEGINNING OF A CURVE TO THE RIGHT, HAVING A RADIUS OF 30.00 FEET; THENCE ALONG SAID CURVE TO THE RIGHT AN ARC LENGTH OF 47.51 FEET, THROUGH A CENTRAL ANGLE OF 90°44'37"; THENCE NORTH 00°07'12" WEST, 305.00 FEET, TO THE BEGINNING OF A CURVE TO THE RIGHT, HAVING A RADIUS OF 30.00 FEET; THENCE ALONG SAID CURVE TO THE RIGHT AN ARC LENGTH OF 46.73 FEET, THROUGH A CENTRAL ANGLE OF 89°15'23"; THENCE NORTH 89°08'12" EAST, 606.91 FEET; THENCE SOUTH 00°07'12" EAST, 365.00 FEET, TO THE TRUE POINT OF BEGINNING AND TERMINUS OF SAID LINE.

ALL BEING A PORTION OF LOTS 3 AND 4 OF THE WADE SHORT PLAT NO. 1 (SP-94-35) AS RECORDED IN BOOK D OF SHORT PLATS, AT PAGES 152-153, UNDER AUDITOR'S FILE NO. 574870, AND A PORTION OF LOTS A, B, AND C OF THE WADE SHORT PLAT NO. 2 (SP-94-36) AS RECORDED IN BOOK D OF SHORT PLATS, AT PAGES 154-155, UNDER AUDITOR'S FILE NO. 574871, RECORDS OF KITTITAS COUNTY, STATE OF WASHINGTON.

### SURVEY NOTES:

1. INSTRUMENT: USING A NIKON DTM-521 THREE SECOND TOTAL STATION WITH RESULTING CLOSURES EXCEEDING THE MINIMUM ACCURACY STANDARDS AS SET FORTH BY WAC 332-130.

2. THE FOLLOWING RECORD OF SURVEY FILED WITH KITTITAS COUNTY, STATE OF WASHINGTON WAS USED TO CALCULATE OR ASCERTAIN THE BOUNDARY AS SHOWN HEREON... BOOK D OF SHORT PLATS, PAGES 152 & 153, AFN 574870 AND BOOK D OF SHORT PLATS, PAGES 154 & 155, AFN 574871. THE BASIS OF BEARINGS IS THE SAME AS THE AFOREMENTIONED RECORD OF SURVEYS.

3. THIS SURVEY MAY NOT SHOW ALL EASEMENTS WHICH MAY PERTAIN TO THIS PROPERTY.

4. PER RCW 17.10.140 LANDOWNERS ARE RESPONSIBLE FOR CONTROLLING AND PREVENTING THE SPREAD OF NOXIOUS WEEDS. ACCORDINGLY, THE KITTITAS COUNTY NOXIOUS WEED BOARD RECOMMENDS IMMEDIATE RESEEDING OF AREAS DISTURBED BY DEVELOPMENT TO PRECLUDE THE PROLIFERATION OF NOXIOUS WEEDS.

5. ANY FURTHER SUBDIVISION OR LOTS TO BE SERVED BY PROPOSED ACCESS MAY RESULT IN FURTHER ACCESS REQUIREMENTS. SEE KITTITAS COUNTY ROAD STANDARDS.

6. THE PURPOSE OF THIS DOCUMENT IS TO PLAT A PORTION OF LOTS 3 & 4 OF SP-94-35, RECORDED IN BOOK D OF SHORT PLATS AT PAGES 152 & 153, AUDITOR'S FILE NUMBER 574870 AND LOTS A, B AND C OF SP-94-36, RECORDED IN BOOK D OF SHORT PLATS AT PAGES 154 & 155, AUDITOR'S FILE NUMBER 574871, RECORDS OF KITTITAS COUNTY, STATE OF WASHINGTON.
7. THE SUBJECT PROPERTY IS WITHIN OR NEAR EXISTING AGRICULTURAL OR OTHER NATURAL RESOURCE AREAS ON WHICH A VARIETY OF ACTIVITIES MAY OCCUR THAT ARE NOT COMPATIBLE WITH RESIDENTIAL DEVELOPMENT FOR CERTAIN PERIODS OF VARYING DURATION. AGRICULTURAL OR OTHER NATURAL RESOURCE ACTIVITIES PERFORMED IN ACCORDANCE WITH COUNTY, STATE AND FEDERAL LAWS ARE NOT SUBJECT TO LEGAL ACTION AS PUBLIC NUISANCES. KITTITAS COUNTY HAS ADOPTED RIGHT TO FARM PROVISIONS CONTAINED IN THE SECTION 17.74 OF THE KITTITAS COUNTY ZONING CODE.

8. THIS SURVEY DOES NOT PURPORT TO SHOW ALL EASEMENTS OF RECORD OR

### ADJACENT PROPERTY OWNERS:

17-18-01096-0064 (LOT 64, DIV. 1) 17-18-01096-0068 (LOT 68, DIV. 1) 17-18-01096-0093 (LOT 93, DIV. 1) 17-18-01096-0095 (LOT 95, DIV. 1) 17-18-01096-0107 (LOT 107, DIV. 1) 17-18-01096-0065 (LOT 65, DIV. 1) 17-18-01096-0092 (LOT 92, DIV. 1) 17-18-01096-0094 (LOT 94, DIV. 1) 17-18-01096-0126 (LOT 126, DIV. 1) 17-18-01096-0137 (LOT 137, DIV. 1) 17-18-01096-0148 (LOT 148, DIV. 1) 17-18-01096-0150 (LOT 150, DIV. 1) 17-18-01096-0147 (LOT 147, DIV. 1) 17-18-01096-0149 (LOT 149, DIV. 1) MDJ DEVELOPMENT INC PO BOX 1117 ELLENSBURG WA 98926

17-18-01096-0066 (LOT 66, DIV. 1) RANDY L BERG ETUX PO BOX 1444 YAKIMA WA 98907

17-18-01096-0067 (LOT 67, DIV. 1) GREGORY E STAHLY ETUX 1507 E HORBERT AVE ELLENSBURG WA 98926

17-18-01096-0171 (LOT 171, DIV. 1) TAMMY R WILSON 711 S MAGNOLIA ST ELLENSBURG WA 98926


17-18-01096-0151 (LOT 151, DIV. 1) UNITED BUILDERS OF WA INC 2112 NOB HILL BLVD YAKIMA WA 98902

17-18-12010-0001 17-18-12010-0007 FLORIDEL M BOWERS TRUSTEE 620 KITTITAS HIGHWAY ELLENSBURG WA 98926

### NOTE:

THE EXISTING UTILITIES AS SHOWN ARE ONLY APPROXIMATE AND ARE BASED ON THE BEST AVAILABLE INFORMATION. IT SHALL BE THE CONTRACTOR'S RESPONSIBILITY TO VERIFY THE SIZE, TYPE, LOCATION, AND DEPTH OF ALL EXISTING UTILITIES PRIOR TO STARTING CONSTRUCTION, AND INFORM THE DESIGN ENGINEER OF ANY DISCREPANCIES.

Call Before You DJg 1-800-553-4344



### RECORDER'S CERTIFICATE ..

County Auditor

Deputy County Auditor

### SURVEYOR'S CERTIFICATE

DAVID P. NELSON DATE

Certificate No...18092.....



108 EAST 2ND STREET CLE ELUM, WA 98922 PHONE: (509) 674-7433 FAX: (509) 674-7419

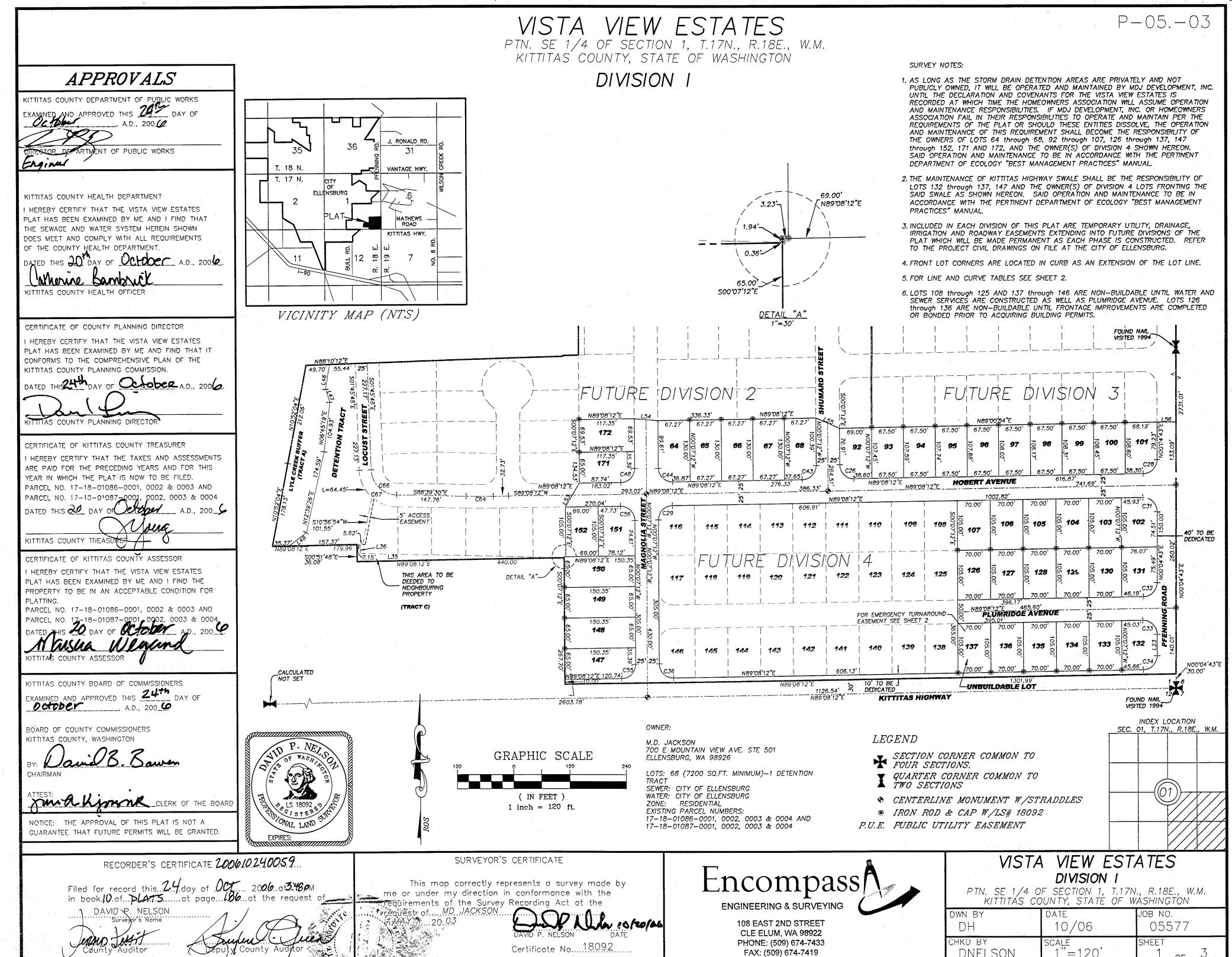
# VISTA VIEW ESTATES DIVISION 4 - A PLAT ALTERATION PTN. SE 1/4 OF SECTION 1, T.17N., R.18E., W.M. KITTITAS COUNTY, STATE OF WASHINGTON

KITTIAS COUNTY, STATE OF WASHINGTON			
DWN BY	DATE	JOB NO.	
D.H./G.W.	10/07	05577	
CHKD BY	SCALE	SHEET	
D. NELSON	N.T.S.	2 <sub>OF</sub> 2	

or 3

DNELSON

 $^{\prime\prime}$  = 120



FAX: (509) 674-7419

P - 05. - 03

### VISTA VIEW ESTATES

PTN. SE 1/4 OF SECTION 1, T.17N., R.18E., W.M. KITTITAS COUNTY, STATE OF WASHINGTON

### DIVISION I

LEGAL DESCRIPTION FOR VISTA VIEW ESTATES DIVISION 1

THAT PORTION OF THE SOUTHEAST QUARTER OF SECTION 1, TOWNSHIP 17 NORTH, RANGE 18 EAST, WHICH IS BOUNDED BY A LINE DESCRIBED AS FOLLOWS:

BEGINNING AT THE SOUTHEAST CORNER OF SAID SECTION 1; THENCE NORTH 00'04'43" EAST, 30.00 FEET, ALONG THE EAST BOUNDARY LINE OF SAID SECTION 1, TO A POINT ON THE NORTH RIGHT-OF-WAY BOUNDARY LINE OF THE KITTITAS HIGHWAY AND THE TRUE POINT OF BEGINNING OF SAID LINE; THENCE CONTINUING ALONG SAID EAST BOUNDARY LINE, NORTH 00'04'43" EAST, 563.12 FEET; THENCE SOUTH 89'55'17" WEST, 40.00 FEET; THENCE SOUTH 89'08'12" WEST, 336.35 FEET; THENCE NORTH 66'19'28" WEST, 54.65 FEET; THENCE SOUTH 89'08'12" WEST, 336.35 FEET; THENCE NORTH 85'40'53" WEST, 50.15 FEET; THENCE SOUTH 89'08'12" WEST, 117.35 FEET; THENCE SOUTH 00'07'12" EAST, 134.53 FEET; THENCE SOUTH 30'26'51" WEST, 58.52 FEET; THENCE SOUTH 00'07'12" EAST, 105.00 FEET; THENCE SOUTH 89'08'12" WEST, 3.23 FEET; THENCE SOUTH 00'07'12" EAST, 270.00 FEET, MORE OR LESS, TO A POINT ON SAID NORTH RIGHT-OF-WAY BOUNDARY LINE; THENCE NORTH 89'08'12" EAST, ALONG SAID NORTH RIGHT-OF-WAY BOUNDARY LINE, 1301.99 FEET, MORE OR LESS, TO THE TRUE POINT OF BEGINNING AND TERMINUS OF SAID LINE EXCEPT ANY PORTION DELINEATED HEREON AS "FUTURE DIVISION 4".

CONTAINING 10.79 ACRES

	 ~	

DETENTION TRACT & TRACT A

LEGAL DESCRIPTION FOR VISTA VIEW ESTATES

THAT PORTION OF THE SOUTHEAST QUARTER OF SECTION 1, TOWNSHIP 17 NORTH, RANGE 18 EAST, WHICH IS BOUNDED BY A LINE DESCRIBED AS FOLLOWS:

BEGINNING AT THE SOUTHEAST CORNER OF SAID SECTION 1; THENCE NORTH 00'04'43" EAST, 30.00 FEET, ALONG THE EAST BOUNDARY LINE OF SAID SECTION 1, TO A POINT ON THE NORTH RIGHT-OF-WAY BOUNDARY LINE OF THE KITTITAS HIGHWAY; THENCE SOUTH 89'08'12" WEST, ALONG SAID NORTH RIGHT-OF-WAY BOUNDARY LINE, 1301.99 FEET; THENCE NORTH 00'07'12" WEST, 267.70 FEET; THENCE SOUTH 89'08'12" WEST, 440.00 FEET; THENCE NORTH 00'51'48" WEST, 36.08 FEET TO THE TRUE POINT OF BEGINNING OF SAID LINE; THENCE SOUTH 89'08'12" WEST, 179.96 FEET; THENCE NORTH 10'52'04" EAST, 390.19 FEET; THENCE NORTH 88'10'12" EAST, 105.14 FEET; THENCE SOUTH 01'45'48" EAST, 227.13 FEET, TO THE BEGINNING OF A CURVE TO THE LEFT HAVING A RADIUS OF 80.00 FEET; THENCE ALONG SAID CURVE TO THE LEFT AN ARC LENGTH OF 64.45 FEET, THROUGH A CENTRAL ANGLE OF 46'09'38"; THENCE SOUTH 10'56'54" WEST, 101.55 FEET; THENCE SOUTH 89'08'12" WEST, 12.77 FEET, MORE OR LESS, TO THE TRUE POINT OF BEGINNING AND TERMINUS OF SAID LINE

CONTAINING 1.34 ACRES

BACKFLOW PREVENTION:


IN LIEU OF REQUIRING A BACKFLOW ASSEMBLY AT THE SERVICE ENTRANCE ON LOTS 64 THROUGH 68, 92 THROUGH 107, 126 THROUGH 136, 147 THROUGH 152, 171 AND 172 OF VISTA VIEW ESTATES ESTATES — DIVISION 1 PLAT, THE OWNER AGREES NOT TO INTERCONNECT, IN ANY FASHION, HIS/HER PRIVATE AUXILIARY WATER SYSTEM, AND TO DO NOTHING THAT WOULD LEAD TO THE OCCURRENCE OF A BACKFLOW EVENT. A CROSS CONNECTION IS A DIRECT LINK BETWEEN DOMESTIC WATER LINES AND A CONTAMINATED SOURCE. DECREASED PRESSURE ON THE PURVEYOR'S SIDE OF THE WATER METER MAY LEAD TO A BACKFLOW PROBLEM, AND THIS IS NOT ALLOWED PER WAC—246—290—490. OWNER FURTHER AGREES TO ACCEPT FULL LEGAL RESPONSIBILITY FOR ALL DAMAGES INCURRED AS A RESULT OF ANY SUCH CROSS CONNECTION, INCLUDING BACKFLOW EVENTS. THE OWNER ACKNOWLEDGES THAT HE/SHE HAS BEEN INFORMED BY THE CITY OF ELLENSBURG OF BACKFLOW PROTECTION REQUIREMENTS AND THE CONSEQUENCES OF A BACKFLOW EVENT.

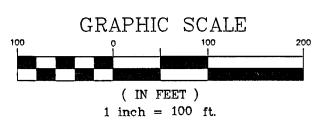
#### PRIVATE PLAT NOTE:

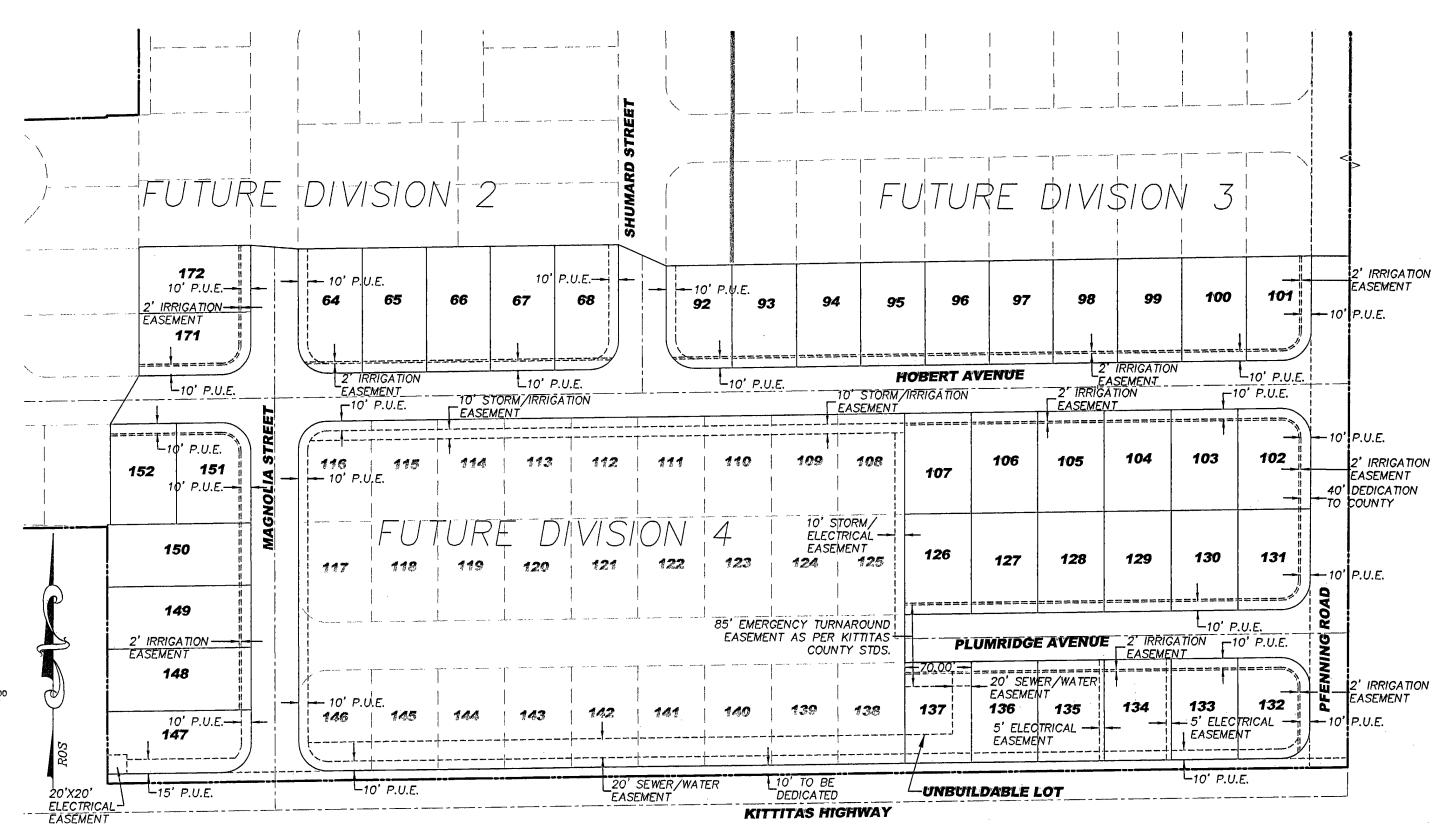
PURCHASERS OF PROPERTY IN THE VISTA VIEW ESTATES — DIVISION 1 PLAT, A SINGLE FAMILY NEIGHBORHOOD, ACKNOWLEDGE, AS AN ASPECT OF PROPERTY OWNERSHIP, THAT THEY ARE PURCHASING PROPERTY IN A PLANNED COMMUNITY. THIS PLANNED COMMUNITY WILL HAVE A DIVERSITY OF HOUSING TYPES AND LAND USES INCLUDING, BUT NOT LIMITED TO, HOUSING OF DIFFERENT CONFIGURATIONS, ATTACHED AND DETACHED, SINGLE AND MULTI—STORY, RENTAL AND PERMANENT RESIDENCES.

	LINE TABLE		
LINE	BEARING	DISTANCE	
L23	N00°04'43"E	45.00	
L35	S88*39'30"E	433.18	
L36	S00°51'48"E	19.05	
L46	N08 <sup>5</sup> 58'26"E	53.57	
L47	N17°18'35"W	29.66	
. L48	N52*59'00"E	47.28	
L53	N30°26'51"E	58.52	
L54	S85°40'53"E	50.15	
L55	S66*19'28"E	54.65	
L56	S89*55'17"E	40.00	

CURVE TABLE			
CURVE	LENGTH	RADIUS	DELTA
C26	47.51	30.00	90°44'37"
C28	46.63	30.00	89*03'29"
C29	46.73	30.00	89*15'23"
C31	47.62	30.00	90 <b>*</b> 56'31"
C32	46.63	30.00	89°03'29"
C33	47.62	30.00	90°56'31"
C34	46.63	30.00	89*03'29"
C36	47.51	30.00	90°44'37"
C43	46.73	30.00	8915'23"
C44	47.51	30.00	90°44'37"
C48	46.73	30.00	89*15'23"
C55	46.73	30.00	89°15'23"
C56	47.51	30.00	90°44′37"
C64	<i>57.73</i>	1500.00	21219"
C66	83.41	55.00	86 <b>°</b> 53'42"
C67	121.33	80.00	86°53'42"







RECORDER'S CERTIFICATE 2006/024 0059.

Filed for record this. 2.4...day of .0.07.... 2006.at3:480M in book. 10.of... DLAT5.......at page. 1.6.7....at the request of DAVID\_P. NELSON

County Additor

Derfuty County Auditor

SURVEYOR'S CERTIFICATE

This map correctly represents a survey made by me or under my direction in conformance with the requirements of the Survey Recording Act at the request of MD JACKSON

Certificate No. 18092

Encompass A SURVEYING

108 EAST 2ND STREET CLE ELUM, WA 98922 PHONE: (509) 674-7433 FAX: (509) 674-7419

# VISTA VIEW ESTATES

PTN. SE 1/4 OF SECTION 1, T.17N., R.18E., W.M. KITTITAS COUNTY, STATE OF WASHINGTON

DWN BY	DATE	JOB NO.
DH	9/06	05577
CHKD BY DNELSON	SCALE 1"=100'	SHEET 3

DIVISION I

PTN. SE 1/4 OF SECTION 1, T.17N., R.18E., W.M. KITTITAS COUNTY, STATE OF WASHINGTON

### P - 05. - 03

### DEDICATION

KNOW ALL MEN BY THESE PRESENT
That we, the undersigned people with interest in the herein described property, do hereby declare subdivide and plat as herein described, and dedicate to the use of the public forever all roads, streets, avenues, places or whatever public property shown hereon.

IN WITNESS WHEREOF, We have set our hands and seals.

MICHAEL D. JACKSON - MANAGING MEMBER

ACKNOWLEDGEMENT

STATE OF WASHINGTON )
COUNTY OF Kithias) s.s.

the corporation that executed the foregoing instrument, and acknowledged the said instrument to be the free and voluntary act and deed of said corporation, for the uses and purposes therein mentioned, and on oath stated that \_\_\_\_\_\_authorized to execute the said instrument and that the seal affixed (if any) is the corporate seal of said corporation.

Witness my hand and official seal hereto affixed the day and year first



Notary Public in and for the State of Washington, residing at My appointment expires

KNOW ALL MEN BY THESE PRESENT
That we, the undersigned people with interest in the
herein described property, do hereby declare subdivide
and plat as herein described, and dedicate to the use of the
public forever all roads, streets, avenues, places or whatever
public property shown hereon.

IN WITNESS WHEREOF, We have set our hands and seals.

Sauy Klillis CASCADE VIEW INC.

ACKNOWLEDGEMENT

STATE OF WASHINGTON )
COUNTY OF Kithitas s.s.

and \_\_\_\_\_\_\_Secretary, respectively, of \_\_\_\_\_\_\_ the corporation that executed the foregoing instrument, and acknowledged the said instrument to be the free and voluntary act and deed of said corporation, for the uses and purposes therein mentioned, and on oath stated that \_\_\_\_\_\_\_ authorized to execute the said instrument and that the seal affixed (if any) is the corporate seal of said corporation.

Witness my hand and official seal hereto affixed the day and year first above written.

### DEDICATION

KNOW ALL MEN BY THESE PRESENT
That we, the undersigned people with interest in the herein described property, do hereby declare subdivide and plat as herein described, and dedicate to the use of the public forever all roads, streets, avenues, places or whatever

IN WITNESS WHERE OF, We have set our hands and seals.

FRONTER BANK

public property shown hereon.

ACKNOWLEDGEMENT

STATE OF WASHINGTON )
COUNTY OF SNOT. ) s.s.

Witness my 31 ho man official seal hereto affixed the day and year first above written on Exp



Notary Public in and for the State of Washington, residing at My appointment expires 7/30/2010

### DEDICATION

KNOW ALL MEN BY THESE PRESENT
That we, the undersigned people with interest in the
herein described property, do hereby declare subdivide
and plat as herein described, and dedicate to the use of the
public forever all roads, streets, avenues, places or whatever
public property shown hereon.

IN WITNESS WHEREOF, We have set our hands and seals.

John Syilly

Darlene L. MILLER

ACKNOWLEDGEMENT

in MAY......20.03

STATE OF WASHINGTON )
COUNTY OF KITHIAS s.s

the corporation that executed the foregoing instrument, and acknowledged the said instrument to be the free and voluntary act and deed of said corporation, for the uses and purposes therein mentioned, and on oath stated that \_\_\_\_\_\_authorized to execute the said instrument and that the seal affixed (if ony) is the corporate seal of said corporation.

Witness my hand and official seal hereto affixed the day and year first

Notary Public in and for the State of Washington, residing at Hithias Co

### EXISTING LEGAL DESCRIPTION:

LOTS 1, 2 3 AND 4 OF THE WADE SHORT PLAT NO. 1 (SP-94-35) AS PER SHORT PLAT RECORDED IN BOOK D OF SHORT PLATS AT PAGES 152 & 153, UNDER AUDITOR'S FILE NUMBER 574870, RECORDS OF KITTITAS COUNTY, STATE OF WASHINGTON.

AND

LOTS A, B, C AND D OF THE WADE SHORT PLAT NO. 2 (SP-94-36) AS PER SHORT PLAT RECORDED IN BOOK D OF SHORT PLATS AT PAGES 154 & 155, UNDER AUDITOR'S FILE NUMBER 574871, RECORDS OF KITTITAS COUNTY, STATE OF WASHINGTON.

ALL IN THE SOUTHEAST QUARTER OF SECTION 1, TOWNSHIP 17 NORTH, RANGE 18 EAST, W.M., KITTITAS COUNTY, STATE OF WASHINGTON.

### SURVEY NOTES:

1. INSTRUMENT: USING A NIKON DTM-521 THREE SECOND TOTAL STATION WITH RESULTING CLOSURES EXCEEDING THE MINIMUM ACCURACY STANDARDS AS SET FORTH BY WAC 332-130.

2. THE FOLLOWING RECORD OF SURVEY FILED WITH KITTITAS COUNTY, STATE OF WASHINGTON WAS USED TO CALCULATE OR ASCERTAIN THE BOUNDARY AS SHOWN HEREON...BOOK D OF SHORT PLATS, PAGES 152 & 153, AFN 574870 AND BOOK D OF SHORT PLATS, PAGES 154 & 155, AFN 574871. THE BASIS OF BEARINGS IS THE SAME AS THE AFOREMENTIONED RECORD OF SURVEYS.

3. THIS SURVEY MAY NOT SHOW ALL EASEMENTS WHICH MAY PERTAIN TO THIS PROPERTY.


4. PER RCW 17.10.140 LANDOWNERS ARE RESPONSIBLE FOR CONTROLLING AND PREVENTING THE SPREAD OF NOXIOUS WEEDS. ACCORDINGLY, THE KITTITAS COUNTY NOXIOUS WEED BOARD RECOMMENDS IMMEDIATE RESEEDING OF AREAS DISTURBED BY DEVELOPMENT TO PRECLUDE THE PROLIFERATION OF NOXIOUS WEEDS.


5. ANY FURTHER SUBDIVISION OR LOTS TO BE SERVED BY PROPOSED ACCESS MAY RESULT IN FURTHER ACCESS REQUIREMENTS. SEE SECTION 12.05 OF THE KITTITAS COUNTY ROAD STANDARDS.

6. ACCORDING TO KCRS 12.11.010, MAILBOX(S) SHALL BE "BREAK-AWAY" DESIGN AND BE APPROVED BY THE U.S. POSTAL SERVICE. SEE WSDOT STANDARD DRAWINGS H-12 SHEET 1-3.

7. THE PURPOSE OF THIS DOCUMENT IS TO PLAT A PORTION OF LOTS 1, 2, 3 & 4 OF SP-94-35, RECORDED IN BOOK D OF SHORT PLATS AT PAGES 152 & 153, AUDITOR'S FILE NUMBER 574870 AND LOTS A, B, C AND D OF SP-94-36, RECORDED IN BOOK D OF SHORT PLATS AT PAGES 154 & 155, AUDITOR'S FILE NUMBER 574871, RECORDS OF KITTITAS COUNTY, STATE OF WASHINGTON.

8. THE SUBJECT PROPERTY IS WITHIN OR NEAR EXISTING AGRICULTURAL OR OTHER NATURAL RESOURCE AREAS ON WHICH A VARIETY OF ACTIVITIES MAY OCCUR THAT ARE NOT COMPATIBLE WITH RESIDENTIAL DEVELOPMENT FOR CERTAIN PERIODS OF VARYING DURATION. AGRICULTURAL OR OTHER NATURAL RESOURCE ACTIVITIES PERFORMED IN ACCORDANCE WITH COUNTY, STATE AND FEDERAL LAWS ARE NOT SUBJECT TO LEGAL ACTION AS PUBLIC NUISANCES. KITTITAS COUNTY HAS ADOPTED RIGHT TO FARM PROVISIONS CONTAINED IN THE SECTION 17.74 OF THE KITTITAS COUNTY ZONING CODE.





### RECORDER'S CERTIFICATE 2006/0240059

DAVID R. NELSON
Surveyor's Name

County Auditor

Deputy County Auditor

SURVEYOR'S CERTIFICATE

This map correctly represents a survey made by me or under my direction in conformance with the requirements of the Survey Recording Act at the request of MD. JACKSON

DAVID P. NELSON DATE

Certificate No. 18092



108 EAST 2ND STREET CLE ELUM, WA 98922 PHONE: (509) 674-7433 FAX: (509) 674-7419

# VISTA VIEW ESTATES DIVISION I

PTN. SE 1/4 OF SECTION 1, T.17N., R.18E., W.M. KITTITAS COUNTY, STATE OF WASHINGTON

101111111111111111111111111111111111111	MASHINGTON			
DWN BY	DATE	JOB NO.		
DH	9/06	05577		
CHKD BY DNELSON	scale N.T.S.	SHEET 3 OF 3		



Kittitas Co Auditor

ENCOMPASS

PLAT

Page: 1 of 1 06/29/2007 04:36P Bk-10 Pg-244

### AFFIDAVIT OF MINOR CORRECTION OF SURVEY

### TO: KITTITAS COUNTY AUDITOR

THIS AFFIDAVIT OF CORRECTION IS TO AMEND THE DEDICATION AND ACKNOWLEDGEMENT PORTION OF THE VISTA VIEW PLAT (P-05-03) AS PER PLAT RECORDED IN BOOK 10 OF PLATS AT PAGES 186, 187, AND 188, UNDER AUDITOR'S FILE No.200610240059, RECORDS OF KITTITAS COUNTY, STATE OF WASHINGTON.

AT THE TIME OF RECORDING THE PROPERTY WAS IN THE OWNERSHIP OF MDJ DEVELOPMENT INC., A WASHINGTON CORPORATION AND NOT MD JACKSON COMPANY, LLC, A WASHINGTON LIMITED LIABILITY COMPANY.

THE FOLLOWING DEDICATION AND ACKNOWLEDGEMENT ARE HEREBY ADDED TO THE VISTA VIEW PLAT.

\*\*DEDICATION\*\*

KNOW ALL MEN BY THESE PRESENTS THAT MDJ DEVELOPMENT, INC., A WASHINGTON CORPORATION, OWNER IN FEE SIMPLE OF THE HEREIN DESCRIBED REAL PROPERTY, DOES HEREBY DECLARE, SUBDIVIDE AND PLAT AS HEREIN DESCRIBED. IN WITNESS WHEREOF, WE HAVE SET OUR HANDS THIS ZOTE DAY OF THE NAME TITLE **ACKNOWLEDGEMENT** STATE OF WASHINGTON ) COUNTY OF KITHERS) S.S. me, the undersigned, a Notary Public in and for the State of Washington, duly On this . commissioned and sworn, personally appeared Michael . President *and*to me known to be the \_ Secretary, respectively, of the corporation that executed the foregoing instrument, and acknowledged the said instrument to be the free and voluntary act and deed of said corporation, for the uses and purposes therein mentioned, and on oath stated that \_\_\_\_\_authorized to ex \_\_\_authorized to execute the said instrument and that the seal affixed (if any) is the corporate seal of said corporation. Witness my hand and official seal hereto affixed the day and year first, above written. Notary Plublic in and fo My appointment **SURVEYING**